Natural Floodplain Functions Alliance Webinar

Part 1: New Developments in River Valley Floodplain Mapping: A Survey of FLPDLN Model Applications – Jude Kastens, Kansas Applied Remote Sensing Program, Kansas Biological Survey

Part 2: TWIP and FLDPLN Applications for Watershed Restoration Activities –Jeff Neel, Kansas Alliance for Wetlands and Streams

Hosted by the Association of State Wetland Managers

Welcome!

If you have any technical difficulties during the webinar you can send us a question in the webinar question



box or call Laura at (207) 892-3399 or e-mail her at laura@aswm.org during the webinar.

Today's Presenters



Jude Kastens, Kansas Applied Remote Sensing Program, Kansas Biological Survey



Jeff Neel, Kansas Alliance for Wetlands and Streams

ASWM Webinar Series Moderator



Jeanne Christie,

Association of State Wetland Managers



Welcome and Introductions (5minutes)

Part 1: New Developments in River Valley Floodplain Mapping: A Survey of FLPDLN Model Applications – Jude Kastens, Kansas Applied Remote Sensing Program, Kansas Biological Survey (40 minutes)

Part 2: TWIP and FLDPLN Applications for Watershed Restoration Activities –Jeff Neel, Kansas Alliance for Wetlands and Streams (30 minutes

Question and Answer (10 minutes)

Wrap-up (5 minutes)

Audio

After joining the webinar, open the Audio panel on the right hand side of your screen.



VolP Users

Select Mic & Speakers. You must have speakers and a microphone to communicate.

Audio

Telephone Users

Select **Telephone** in the Audio pane. You will see the call-in number, an access code and

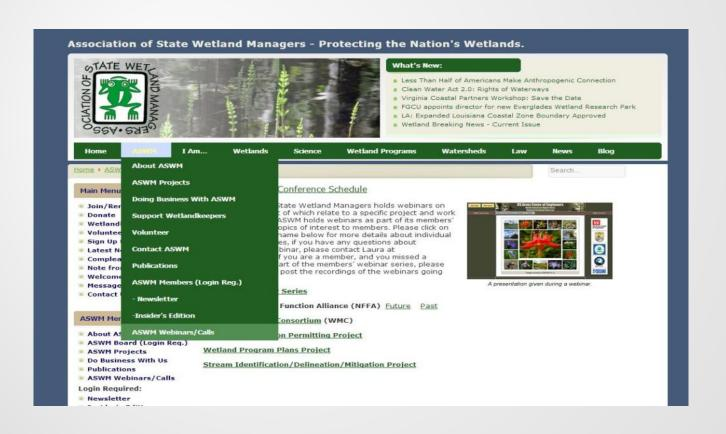


audio PIN that will allow us to unmute your line if you wish to ask a question during the webinar.

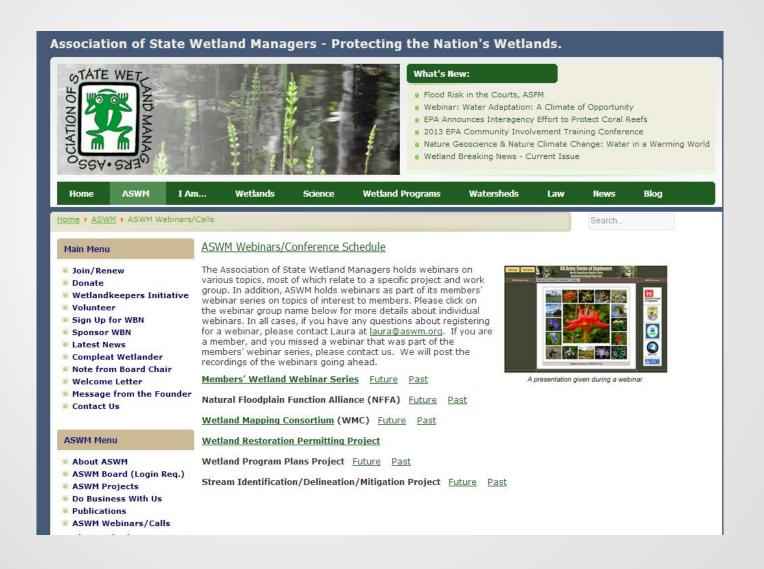
When using the **telephone**, please mute both the speakers and microphone on your computer, as they may cause an echo.

Webinar Recordings

The recorded webcasts and PowerPoints for the July 2012 through November 2013 are available.



Webinar Schedule/Recordings



Webinar Schedule/Recordings

Recently Recorded ASWM Webinars

The Association of State Wetland Managers hosts and records 3-5 webinars each month. Below are some recent presentations. For more information on future and past webinars, <u>click here</u>.

Special ASWM Webinar: Wetland Link International North America

Moving toward Floodplain Restoration at Scale on the Illinois River and Upper
Mississippi Basin: Valuing Ecosystem Services, Demonstrating Flood
Reduction, and Policy Implications – Douglas Blodgett, Director of River
Conservation, The Nature Conservancy in Illinois and Charles E. Theiling, Large
River Ecologist, U.S. Army Corps of Engineers Rock Island District

NWI+ Data What It Is and How It's Being Used – Ralph Tiner, Regional NWI Coordinator, Northeast Region, U.S. Fish and Wildlife Service

Reforming Federal Support for Risky Development – David Conrad, Consultant, Water Resources Policy, and Edward A. Thomas, Esq. President, Natural Hazard Mitigation Association

Future Schedule



- NFFA Alternates between conference calls and webinars each month. Future dates and times will be based on survey results
- NFFA webpages are located at: http://aswm.org/watersheds/-natural-floodplain-function-alliance
- Steering committee schedule: In addition to the NFFA calls and webinars, steering committee conference calls are held on the 4th Thursday of each month at 3:00 p.m. eastern. If interested in participating on the steering group, please contact Shana Udvardy at sudvardy@gmail.com

Future Schedule



- Monday, February 10 conference call
 3:00 p.m. EST (2:00 p.m. CST, 1:00 p.m. MST, 12:00 p.m. PST)
- Monday, March 10 webinar (European floodplain management framework)
 3:00 p.m. EST (2:00 p.m. CST, 1:00 p.m. MST, 12:00 p.m. PST)
- Monday, April 14, at 3:00 p.m. eastern conference call

Currently conference calls and webinars are generally held alternating months on the second Monday of the month at 3:00 p.m. eastern, 2:00 central, 1:00 mountain, and 12:00 pacific – October and November have been moved a week later due to holidays on the 2nd Monday those months.

Next Steps

- This is part of the monthly series of webinars and conference calls for participants in the Natural Floodplain Function Alliance
- This webinar will be recorded and will be posted to the NFFA web page following post processing (@ 3 weeks)
- If you would like to identify future topics you would like please contact Shana Udvarney, <u>SUdvardy@ccap.org</u>





Welcome and Introductions (5minutes)


Part 1: New Developments in River Valley Floodplain Mapping: A Survey of FLPDLN Model Applications – Jude Kastens, Kansas Applied Remote Sensing Program, Kansas Biological Survey (40 minutes)

Part 2: TWIP and FLDPLN Applications for Watershed Restoration Activities –Jeff Neel, Kansas Alliance for Wetlands and Streams (30 minutes

Question and Answer (10 minutes)

Wrap-up (5 minutes)

Changing over to Jude's Computer...



Questions/Discussion



Thank You for Participating!

