

Ronald D. Flanagan, CFM Planning Consultant Presented by:

### Ronald D. Flanagan, CFM Principal Planner Flanagan & Associates, LLC Land-Use & Natural Hazards Planning Consultants

3015 E. Skelly Drive, Suite 270, Tulsa, OK 74105 Phone: (918) 749-2696

> E-mail: rdflanagan@rdflanagan.com Website: www.rdflanagan.com



#### **Dedication**

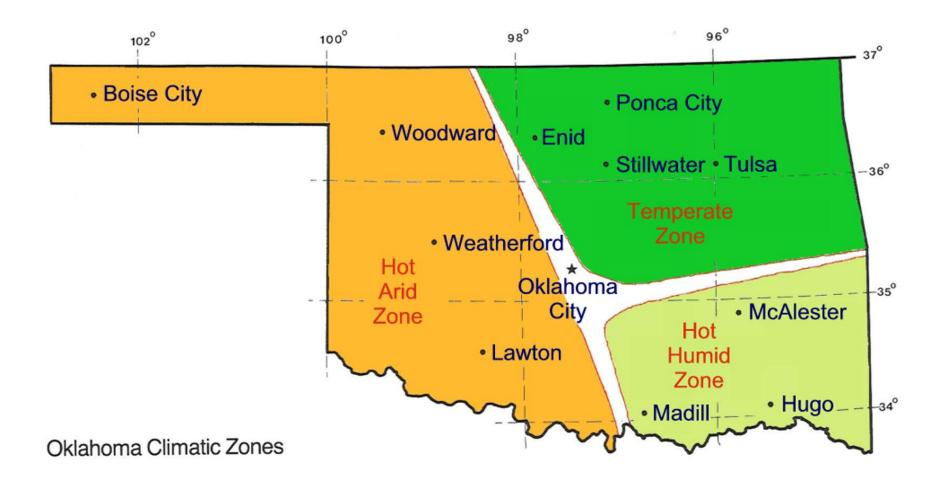
To the Individuals who dedicated their lives to the protection of their fellow citizens

### The Keys to Tulsa's (Anybody's) Successful Floodplain Management Program:

1. Events 2. Media 3. Citizen Involvement 4. People **5. Elected Officials/Govt. Staff** 6. Organizations/Partnerships 7. Programs 8. Funding

# History

## 1898 - 1970



Oklahoma is at the Convergence of the Three Climatic Zones, Making for Extreme Weather Patterns





### **1957 Flooding on the Arkansas River**



Bixby Is Hoping for Best, Boy Rescued Alive After Grimly Ready for Worst 231/2 Hours Buried in Well By FRANK LESLIE. BIXBY, May 17-Oft-Booded residents of this lowland com-BIXBS, May 17-Oft-Booded residents of this lowiand com-bulket, sheat 33, of sear Lod-munity were hoping for the best, but looking for the worst say He tell min Turner erees.

Can's Eland Aron Elight DOCTODS SAY

Dr. and Mrs. Charles Hobbs of Kingfisher, Earl Hamil; Loval. was reported sale at Hermonary

Friday as they prepared for the Arkansas' enalaught of flood, sile of a flash flood near his home

Police, Guard Begin Flood Relief Work

By JOHN CLATTON

Emergency evacuation efforts by the Civil Defense Adarea, even if the river has not imminization in Tuiss-and coordinated agenvies-were set ari any trucks in there." Sheriff of motion at 8 p m. Friday for

flood Three others, believed to be missing, were found while at-

#### Missing Located ; Lockted near Hennessey were

Seven persons have died in the


aber man was reported missing

The missing man is Boland

get the people to move out. Oure the water gets into that

Loom Ominerally Close At mideight, rising waters in Cherry creek area morth of the list at heidge inemed eminously close to the Garden

City area and sheriff's officers early Saturday sounded sizers and insidepeakers in an effort to



### The Promise of Urbanization



### **Typical Urban Drainage Channel**



### **Concrete-Lined Single Purpose Urban Drainage Channel**

## The Floodplain Wars

### 1970 - 1984


What is Influencing the Trend of Increased Property at Risk

**Current National Policy:** 


- Promotes intensification in risk areas
- Ignores changing conditions
- Ignores adverse impacts to existing properties
- Undervalues natural floodplain functions



Citizen Leaders Converge on City Hall to Demand Action on Flooding Problems



### Stan Williams & Commissioner Norma Eagleton




Honoring Charles Hardt, Tulsa's Floodplain Management Guiding Light




### J.D. Metcalfe, Gilbert White, Ron Flanagan

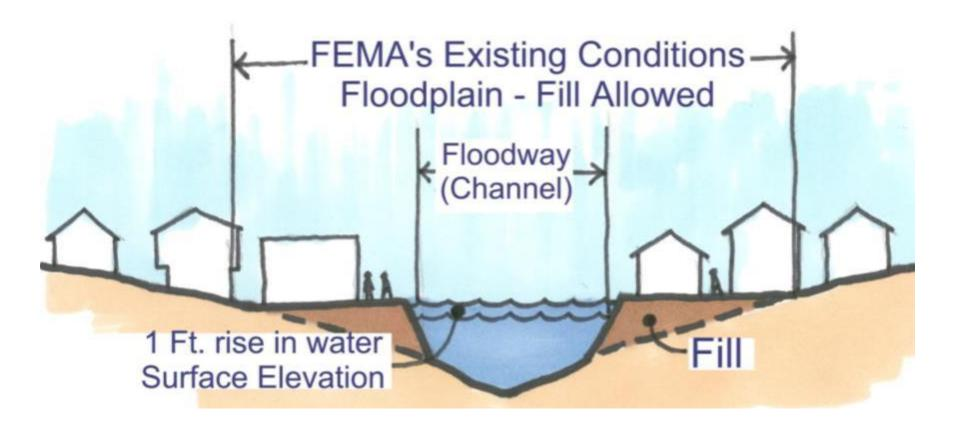


#### Larry Larsen, Director, Association of State Floodplain Managers

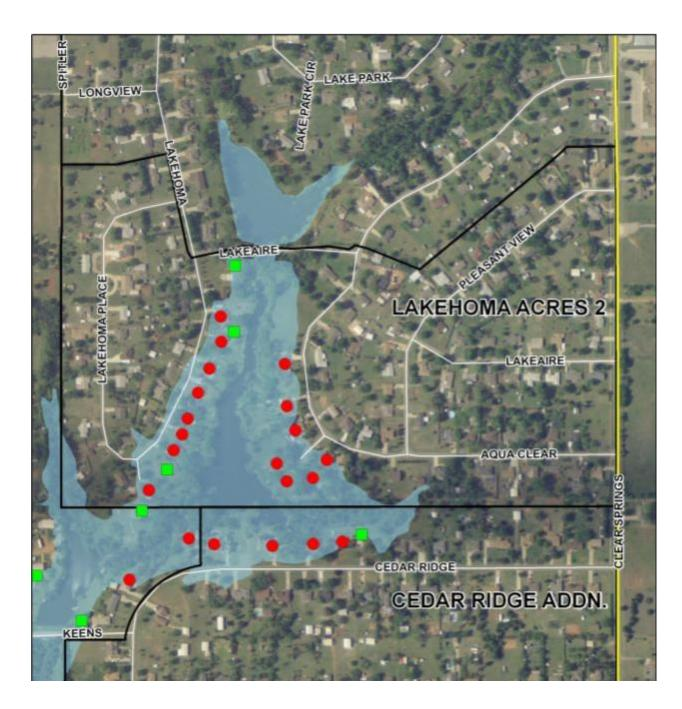




Dr. Jon Kusler Association of State Wetland Managers A Lifetime of Service



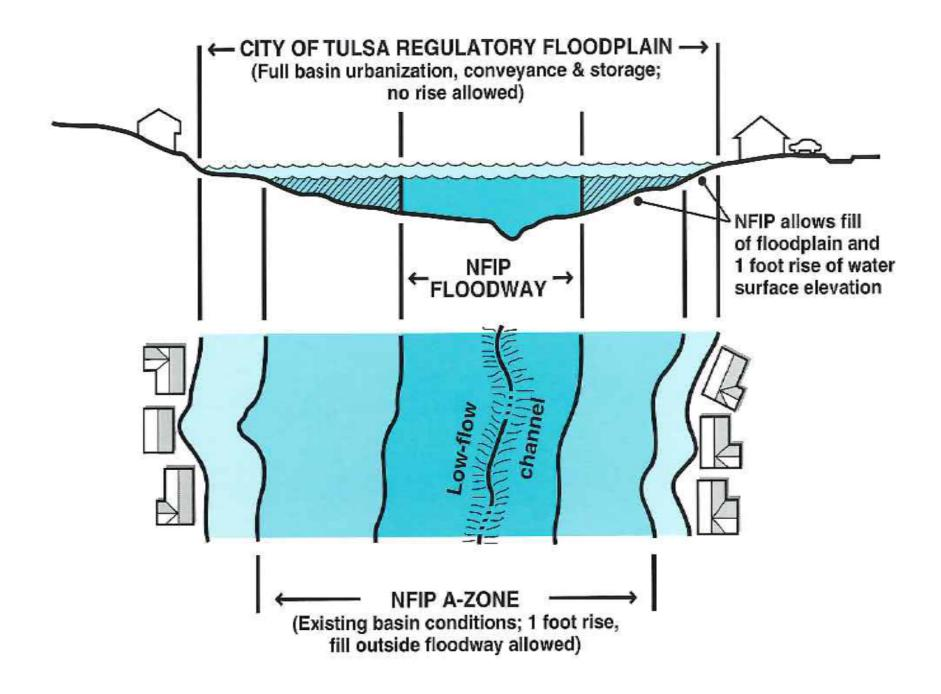
### **FEMA's NFIP Floodplain**

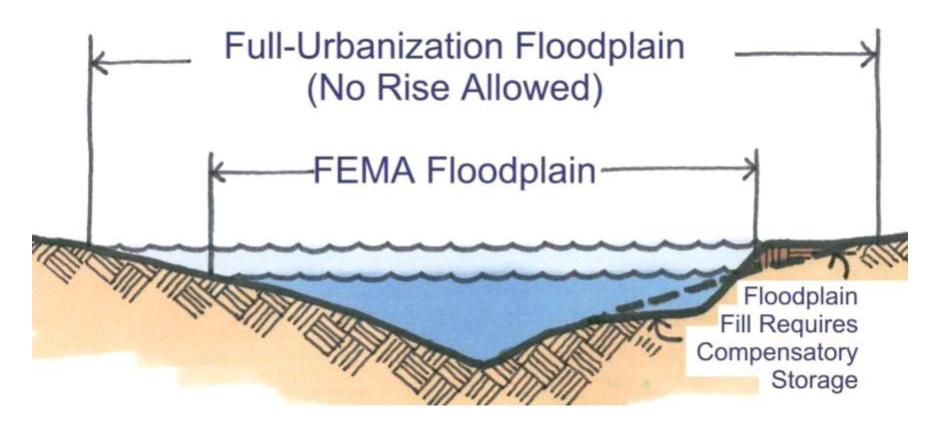


Legally Permitted Development after Basin Urbanization



- Use a comprehensive watershed approach
- CRS can provide a guide and Framework for going beyond the NFIP's minimum requirements



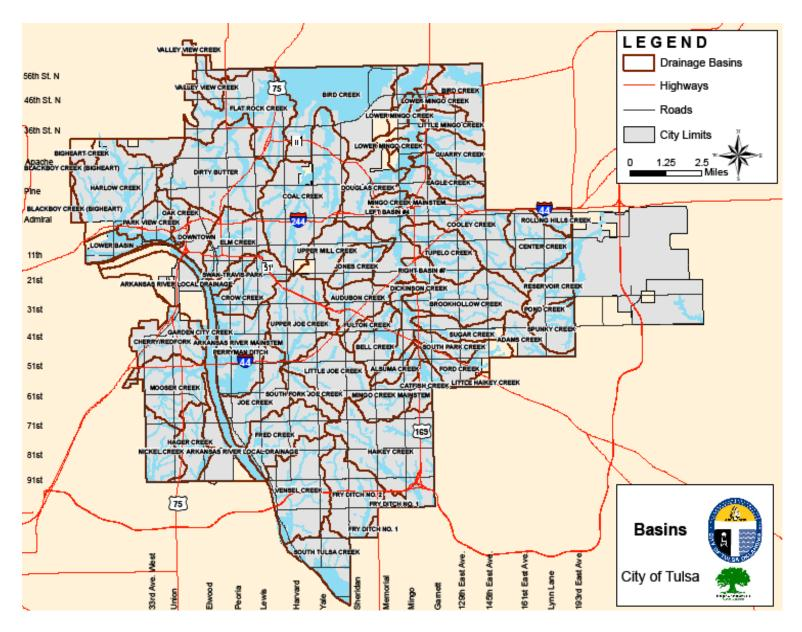


### **Tulsa's Regulatory Floodplain-**

Full Urbanization of the Basin No Rise in Flood Elevation No Net Loss of Floodplain Storage



#### **Commissioner Metcalfe, Ken & Ruth Wright**



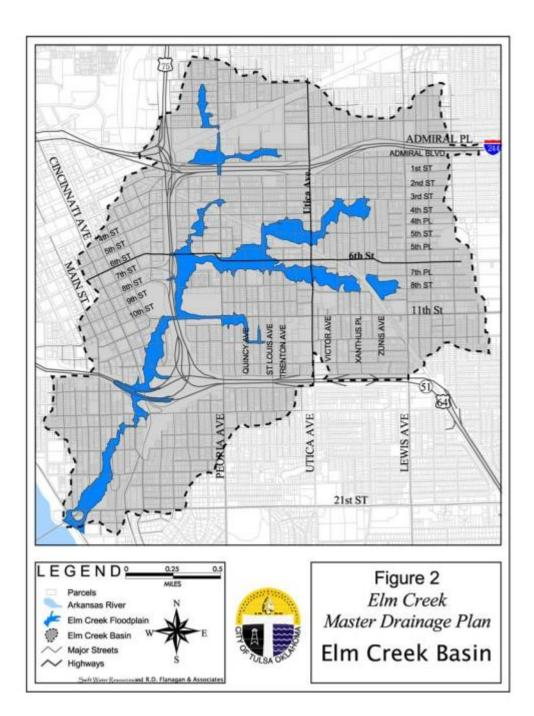
**Tulsa's Drainage Basins & Master Drainage Plans** 



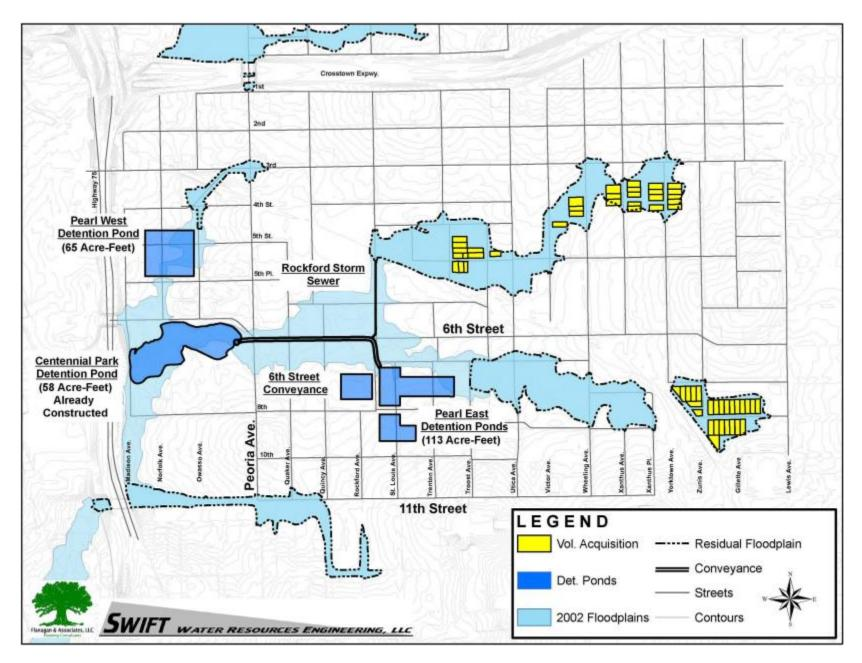
Multi-Disciplinary Design Team-Engineers, Planners, Architects, Landscape Architects



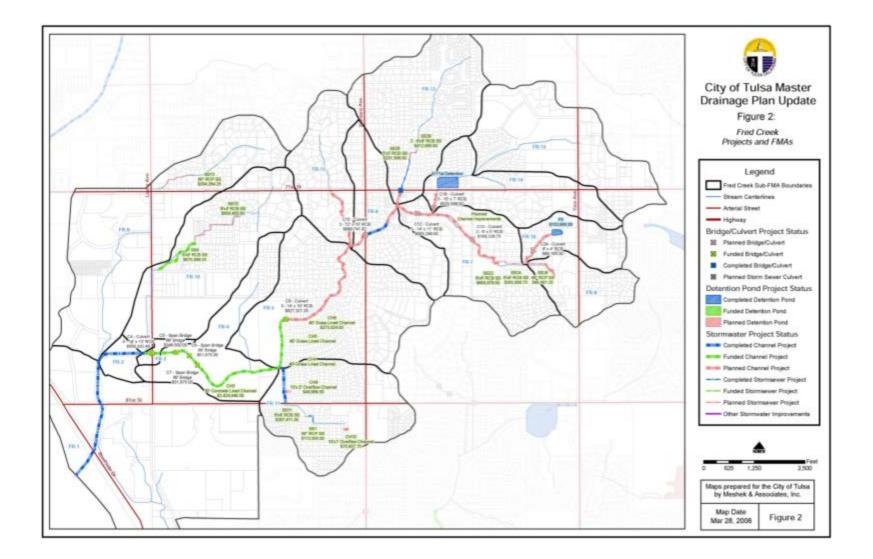
**Public Meetings to Review Plans** 



Basin-wide Comprehensive Master Drainage Plan



**Recommended Plan- A Mix of Structural and Non-Structural Solutions** 





### 1984 - 1990



#### **1984 Flood Damages to Residential Neighborhoods**



**Courageous Mayor Terry Young** 



### Moving a Flooded House from the Mingo Creek Acquisition Area (1985)



Tulsa's Elected Floodplain Champions: Commissioners Patty Eaton & J.D. Metcalfe, Mayor Terry Young



City of Tulsa's **Storm Drainage & Hazard Mitigation Advisory Board** oversees the Flood Management Program



#### **Our 1984 Vision for the Mingo Creek Floodplain**



**Tulsa's Arkansas River Parks Trail** 



#### **River Parks Greenway Bicycle and Pedestrian Trail System**

## The City of Tulsa's CRS and Floodplain Management Program





French Wetmore, Ann Patton



Tulsa, Nation's First CRS Class 3 Community October, 2000



#### Mayor Susan Savage, Commissioner J.D. Metcalfe



2003 – Tulsa Receives Nation's First CRS Class 2 Designation

#### **City of Tulsa 2014 Official Notice**

Flood Hazard Information About <u>Your</u> Property



Your property is located in or near an area subject to flooding. It may be within a FEMA Special Flood Hazard Area (SFHA), or the City of Tulsa Regulatory Floodplain within the City of Tulsa.

The FEMA SFHA is an area subject to inundation by the base (one percent annual chance) flood. What does this mean for you? Please read on.

#### Flood Insurance Available for All Properties in Tulsa

The Federal Emergency Management Agency says that if your home is located in a high-risk flood zone, there is a 26 percent chance it will flood during the life of a 30-year mortgage. Up to 25 percent of all National Flood Insurance Program claims come from structures outside of high-risk areas. Did you know the City of Tulsa has a 40 percent discount for homeowners in a SFHA on flood insurance, and a 10 percent discount for all other properties? Most homeowners' policies do not cover flood losses. You can protect your home and contents through the National Flood Insurance Program.

You should obtain coverage for structure and contents. There can be more damage to the contents than the structure. Renters can buy contents coverage even if the owner does not insure the structure. There is a 30-day waiting period before the policy becomes effective.

Flood insurance is required by law in order to obtain federally secured financing to buy, build, or renovate a structure located in a FEMA SFHA. This financing includes federal grants, FHA and VA loans, and most conventional mortgage loans.

To find out more about flood insurance, contact any licensed property/ casualty agent or broker-the same person who sells your home and auto policies. All agencies charge the same premiums.

Official City of Tulsa Floodplain Notice Sent to all Floodplain Properties Annually



#### Mingo Creek Greenway Acquisition Area



City of Tulsa/Corps of Engineers' Plan for Stormwater Detention Ponds along Mingo Creek



#### **Plan for Metcalfe Detention Pond**



#### Mingo Creek Detention Pond During Flooding Event



#### **McClure Multi-Use Park & Stormwater Detention Facility**

### but it looks like one, doesn't it?

THIS IS NOT A PARK

It's a multi-purpose stormwater facility in Tulsa, Oklahoma.



#### **Brookwood Regional Stormwater Detention Facility**




#### **Nelson Regional Detention Pond & Soccer Fields**



#### Mingo Creek Multi-Use Regional Stormwater Detention Pond




#### Multi-Use Greenways along Tulsa's Urban Streams



#### **Candlelight Acquisition Area Green Space**



Sustained Funding Allows Improvements & Ongoing Maintenance



### Creating a more Natural Approach to the City's Streams




#### The New Look of Tulsa's Urban Drainage/Open Space



Tulsa has Dedicated 6,294 Acres of Floodplain to Open Space



#### Honoring Nature in the Urban Environment



#### **Centennial Park Stormwater Detention Pond**



#### **Centennial Park Multi-Objective Detention Pond**



Ann Patton, Ruth & Ken Wright, Ron Flanagan City of Tulsa's Recognition of Wright's Contributions to the City's Floodplain Management Program

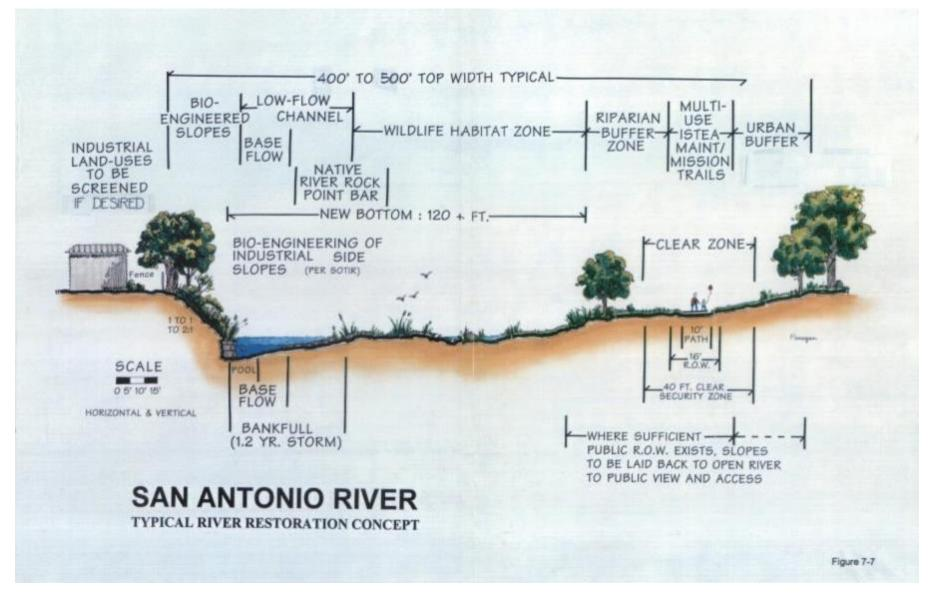


#### Flood Fighter's Reunion


Top (L to R) Stan Williams, Dr. Judith Finn, Ron Flanagan Bottom (L to R) Ann Patton, Norma Eagleton, Nancy Kincaid, Janet Meshek

# Challenges Primary Hazards of a Successful Program:

Complacency Apathy



#### San Antonio River Plan



#### "Natural Bottom" Channel



**Creating Multi-Use Places where Families can enjoy Nature** 

## **Questions/Discussion**