

### **Governors' South Atlantic Alliance**

### Coastal Wetlands Monitoring

Kim Matthews (kmatthews@rti.org)
October 4, 2016





This project is funded by EPA Region 4 Wetland Program Development Grant to the Governors' South Atlantic Alliance.

## **Project Objectives**

- Improve coordination of fragmented coastal wetlands monitoring programs across NC, SC, GA, and FL
- Identify opportunities to enhance comparability of wetland monitoring programs
- Build awareness of available data and improve information sharing



## Approach

- Establish a Regional Monitoring Workgroup reflecting the expertise in the region on coastal wetlands monitoring
- Generate a catalog of coastal wetlands monitoring data
- Assess the comparability of state monitoring efforts



### 1. Formation of the Workgroup

### Workgroup Membership

- Includes collectors and users of monitoring data
- Representation from state and federal governments, universities, non-profits, and others
- 3-5 members per state

### **Active Participation Process**

Monthly webinars and three in-person meetings

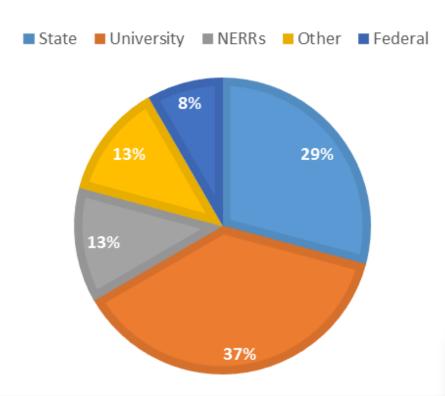
### Feedback Loop

Re-evaluation decisions made at previous meetings

### **Ownership of Process**

Key decision discussed and determined by majority

# Workgroup Members

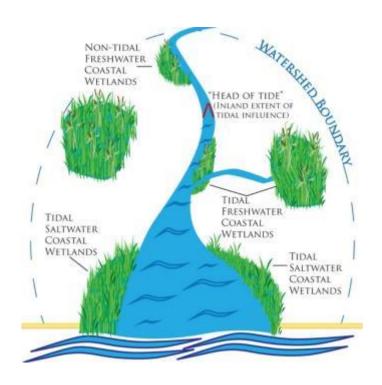






## Target Population: Coastal Wetlands

 Saltwater wetlands that occur along the coastal shorelines and <u>freshwater wetlands</u> that extend inland within the coastal drainages.





## Target Population (more than just wetlands)



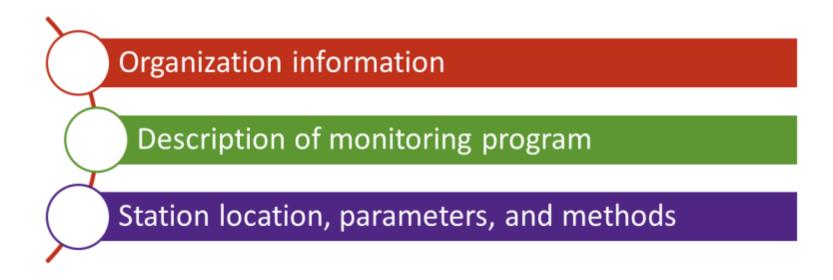


Examples of coastal wetland types. Forested wetland (top left); oyster reef bed (top right); estuarine marshes (bottom left); and planted marsh (bottom right).





- Catalog of stations and available monitoring data for coastal wetlands in South Atlantic states
- Created using MS Access
- Easy-to-use interface to query data
- Accessible through GSAA Web site

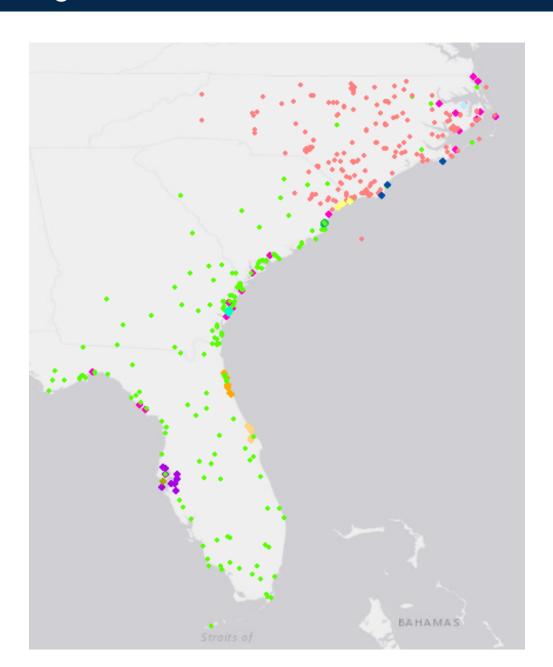


- 12+ Organizations
- 18+ Monitoring Programs
- Over 600 stations

#### Legend

#### Organizations

- · University of South Carolina
- Coastal Carolina University
- EPA NWCA
- FL FWCC FWRI
- GTM NERR
- NC NERR
- NC DWR
- NCSU
- Sapelo NERR
- SJRWMD
- TBWP
- USFWS SRIM

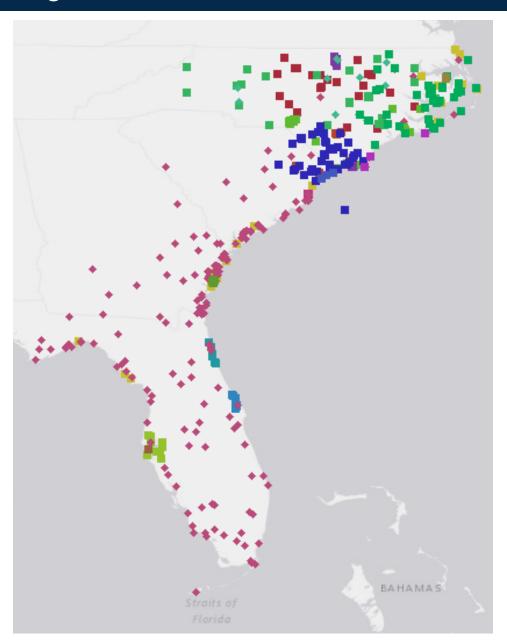


- 12+ Organizations
- 18+ Monitoring Programs
- Over 600 stations

#### Legend

#### **Monitoring Program**

- SEIWA (NC/SC)
- CHIMP (FL)
- CWEM (FWS)
- CWRE (FL)
- Headwater Wetlands (NC)
- NC Mitigation Success
- NCWAM Verification
- GTM NERR SWMP
- GIW Connectivity (NC)
- LoBOS (SC)
- North Inlet (SC)
- NWCA
- NWCA Intensification
- NC NERR SWMP
- Mitigation Evaluation (NC)
- Sapelo NERR SWMP
- Tampa Bay
- TOWeR



#### **Station Information**

- Site Name and Description
- Coordinates
- State, County, HUC, Waterbody Name
- Wetland Category
- Wetland Type (USFWS, HGM, Other)
- Monitoring start and end dates
- Sample Design
- Parameters and Methods
- Link to Station and Data

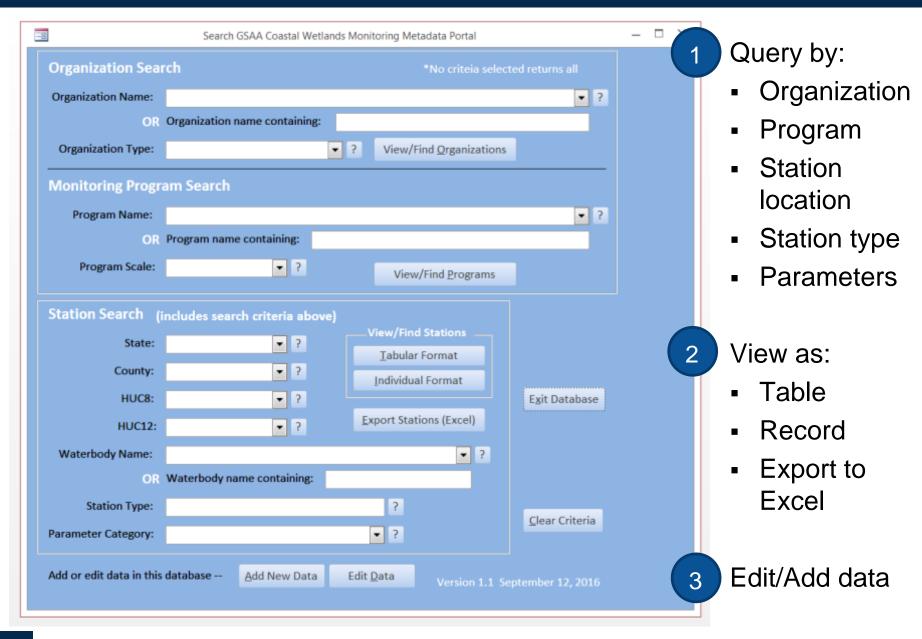


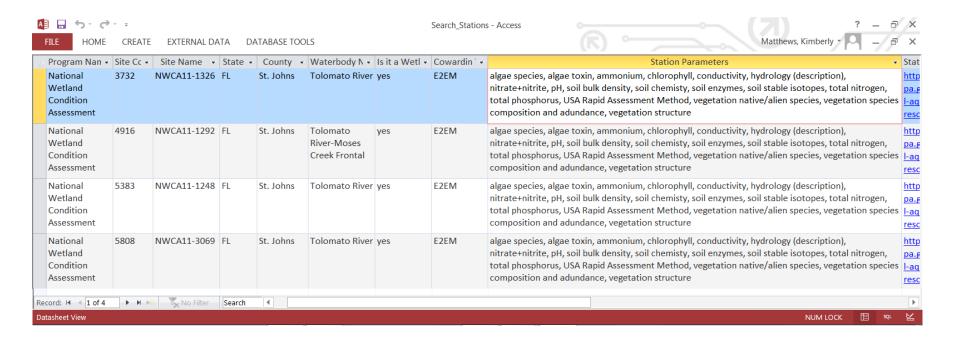


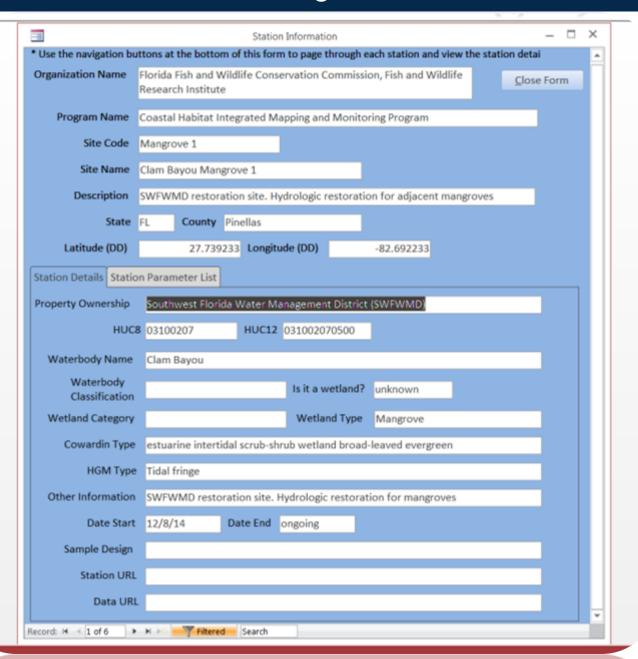


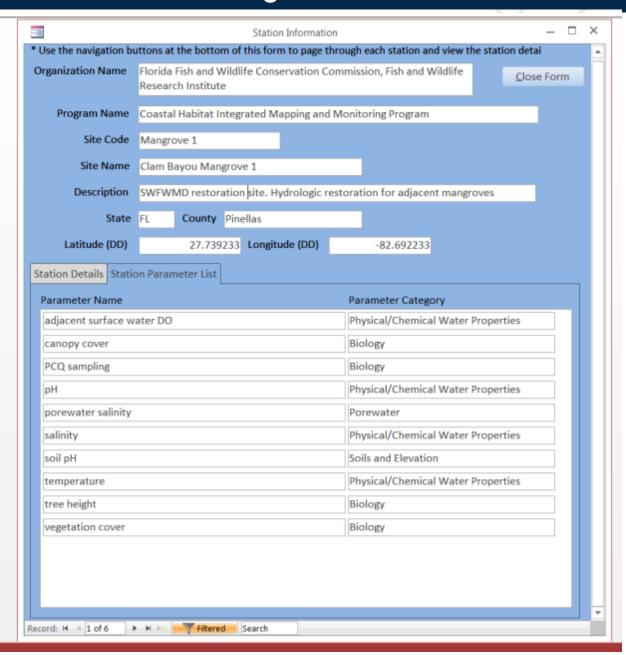


Category	Parameters
Atmospheric Conditions	Air temperature, relative humidity, barometric pressure, wind direction, wind speed, precipitation, total PAR
Soils and Elevation	Chemistry, bulk density, soil enzymes, stable isotopes, surface elevation, feldspar horizons, vertical accretion
Porewater	Salinity, chloride, iron, nitrogen, phosphorus, sulfide, temperature
Physical/ Chemical Water Properties	Water temperature, pH, dissolved oxygen, salinity, chlorophyll-a, nutrients, metals
Hydrology	Water level, elevation, hydrology description, hydrologic indicators
Biology	Vegetation (plant height, canopy cover, species composition), benthic marcoinvertebrates, amphibians, fish, algae
Rapid Assessment Methods	USA RAM, Ohio RAM, NC WAM, LDI
GIS	NWI Plus, NC CREWS, Shoreline Characterization, SAV coverage



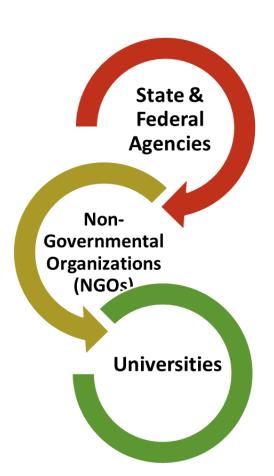






### 3. Assess the comparability of state monitoring efforts

- Program Goals and Objectives
- Available Resources
  - Staffing
  - Expertise
- Data Collection Methods
- Assessment Methods
- Future Needs



### Next Steps

- Finalize Coastal Wetlands Monitoring Metadata
   Portal
  - Complete User's Guide
  - Available on GSAA website
- Compile information on monitoring methods across region
- Identify opportunities for collaboration
  - Conduct survey of workgroup members to determine current gaps and future needs
  - December meeting identify potential collaborations to enhance wetland monitoring

# Thank you to Workgroup members

North Carolina	
Cyndi Karoly & Kristie Gianopulos	NC Division of Water Resources
Marcelo Ardon-Sayao	East Carolina University
Mike Burchell	North Carolina State University
Dean Carpenter	Albemarle-Pamlico National Estuary Partnership
Brandon Puckett	NC National Estuarine Research Reserve (NERR)
Tancred Miller	NC DEQ Division of Coastal Management
Christine Pickens	The Nature Conservancy
Curt Richardson	Duke University
Georgia	
Jan Mackinnon & Dominic Guadagnoli	GA Department of Natural Resources
Merryl Alber & Jessica O'Connell	University of Georgia
Nicole Rankin	US Fish and Wildlife Service
Doug Sampson	Sapelo Island National Estuarine Research Reserve
Katy Smith	University of Georgia
Florida	
J. Cho	Bethune-Cookman University
Nikki Dix	Guana Tolomato Matanzas NERR
Laura Geselbracht	The Nature Conservancy
Paul Haydt & Chuck Jacoby	St. Johns River Water Management District
Ryan Moyer & Kara Radabaugh	Florida Fish and Wildlife Research Institute
Kelly Reiss	University of Florida
South Carolina	
David Graves & Rusty Wenerick	SC Dept. of Health & Environmental Control
Jim Morris	University of South Carolina
Denise Sanger	SC Department of Natural Resources
Richard Viso	Coastal Carolina University
EPA	
Rhonda Evans	EPA Region 4
Pete Kalla	EPA Region 4