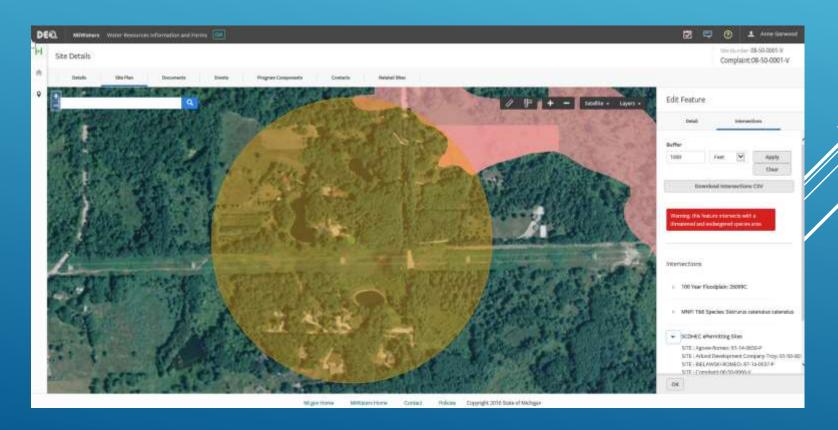
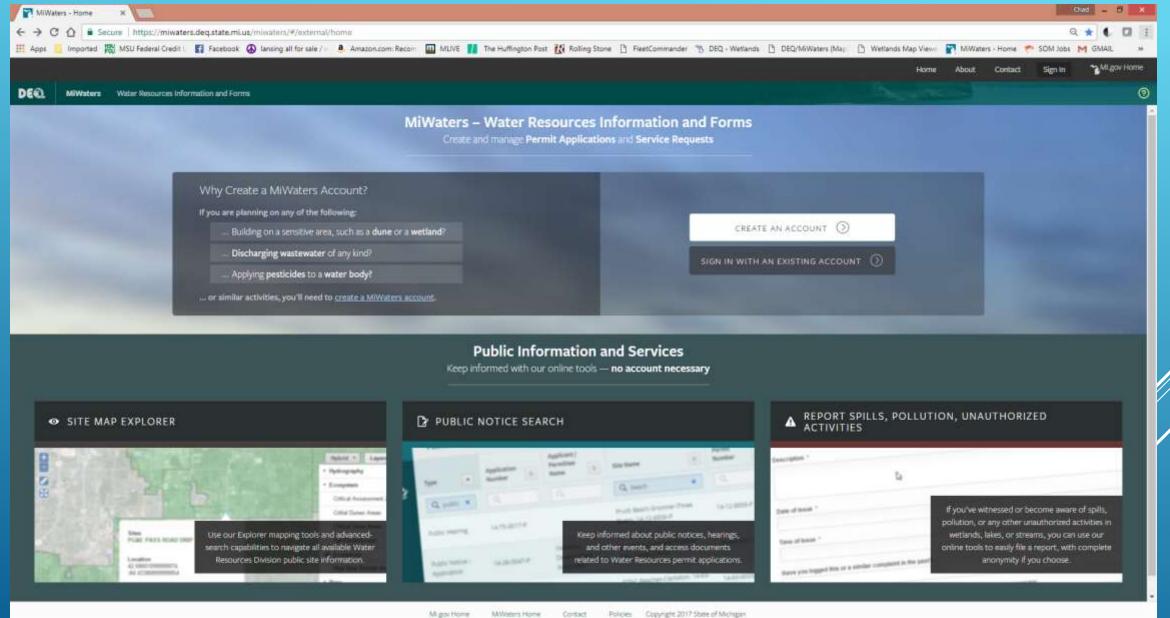
USING GIS FOR BETTER PROJECT SCREENING AND EVALUATION



Chad Fizzell
Wetlands Specialist



APPLICATION SCREENING -- MIWATERS





MOA between EPA and DEQ

EXAMPLES

Interstate Waters
Drinking Water Intakes

State Law (NREPA)

EXAMPLES

State Natural Rivers
State Historic/Archaeological Sites

MI Coastal Zone Management Program

EXAMPLES

CZM Certification

Some Criteria addressed in both MOA and State Law

EXAMPLES

Contamination T&E Species



- STATE OR FEDERALLY LISTED OR THREATENED OR ENDANGERED SPECIES (including USFWS designated critical habitat areas)
 Data Source: MI Natural Features Inventory
- INTERSTATE WATERS (including tribal lands)
 Data Source: Wetlands, Lakes, and Streams unit, DEQ
- AREAS OF KNOWN OR SUSPECTED CONTAMINATION (Superfund, etc.)
 Data Source: Remediation and Redevelopment Division, DEQ



AREAS OF KNOWN OR SUSPECTED CONTAMINATION
 (Dredge sediment testing requirements)
 Data Source: Remediation and Redevelopment Division, DEQ

- PROXIMITY TO A PUBLIC WATER INTAKE (within one mile)
 Data Source: Office of Drinking Water, DEQ
- NATIONAL AND STATE PARKS
 Data Source: Conservation and Recreation Lands (CARL), Ducks Unlimited



- FISH AND WILDLIFE SANCTUARIES AND REFUGES
 Data Source: Conservation and Recreation Lands (CARL), Ducks Unlimited
- NATIONAL AND HISTORICAL MONUMENTS
 Data Source: Conservation and Recreation Lands (CARL), Ducks Unlimited
- FEDERAL WILDERNESS AREAS AND PRESERVES
 Data Source: Conservation and Recreation Lands (CARL), Ducks Unlimited



NATIONAL HISTORIC PRESERVATION ACT SITES

Data Source: State Historic Preservation Office

NATIONAL WILD AND SCENIC RIVERS
 Data Source: US National Park Service

 STATE DESIGNATED WILDERNESS/NATURAL AREAS, OR ENVIRONMENTAL AREAS

Data Source: MI Department of Natural Resources



- STATE HISTORIC OR ARCHAEOLOGICAL SITES
 Data Source: State Historic Preservation Office
- IDENTIFIED RECHARGE AREAS FOR DRINKING WATER AQUIFERS
 Data Source: Office of Drinking Water, DEQ
- IDENTIFIED RARE OR UNIQUE ECOLOGICAL TYPES
 (Rare and Imperiled Community Types)
 Data Source: MI Natural Features Inventory



MICHIGAN NATURAL RIVERS

Data Source: MI Department of Natural Resources

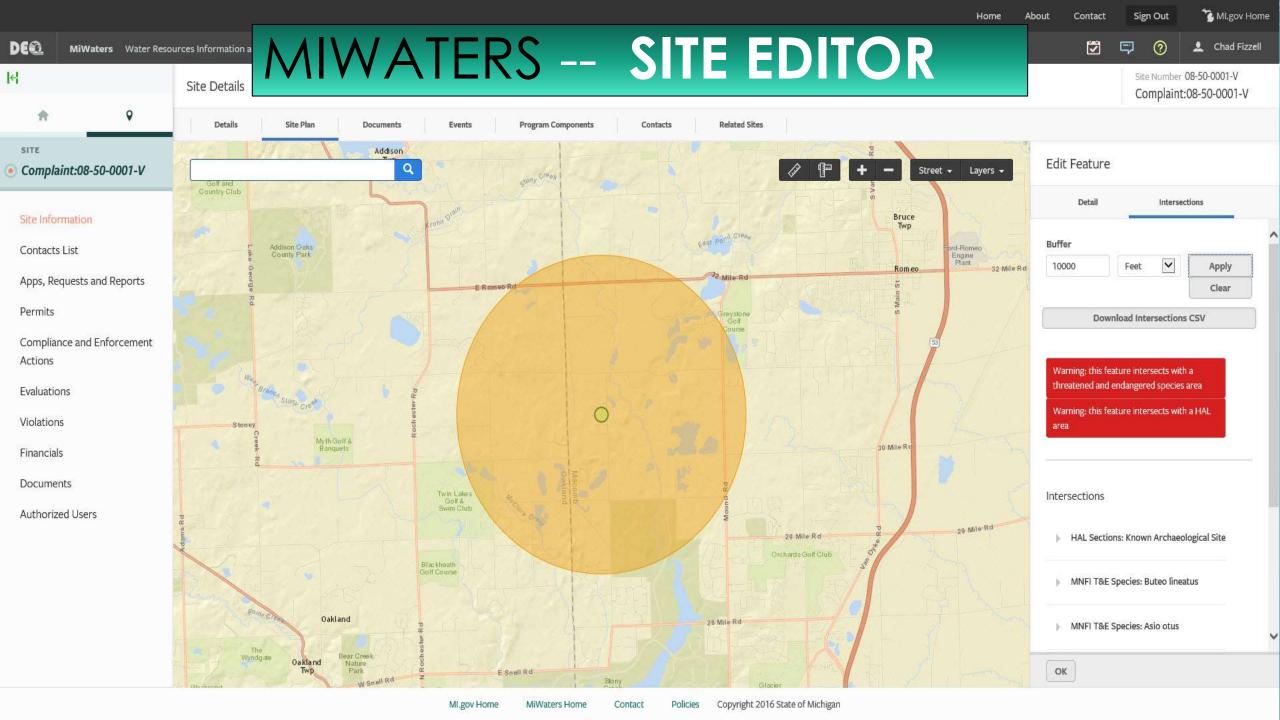
USACE SECTION 10 AREAS

Data Source: Wetlands, Lakes, and Streams Unit, DEQ

MICHIGAN'S COASTAL ZONE

Data Source: MI Coastal Zone Management Program, DEQ

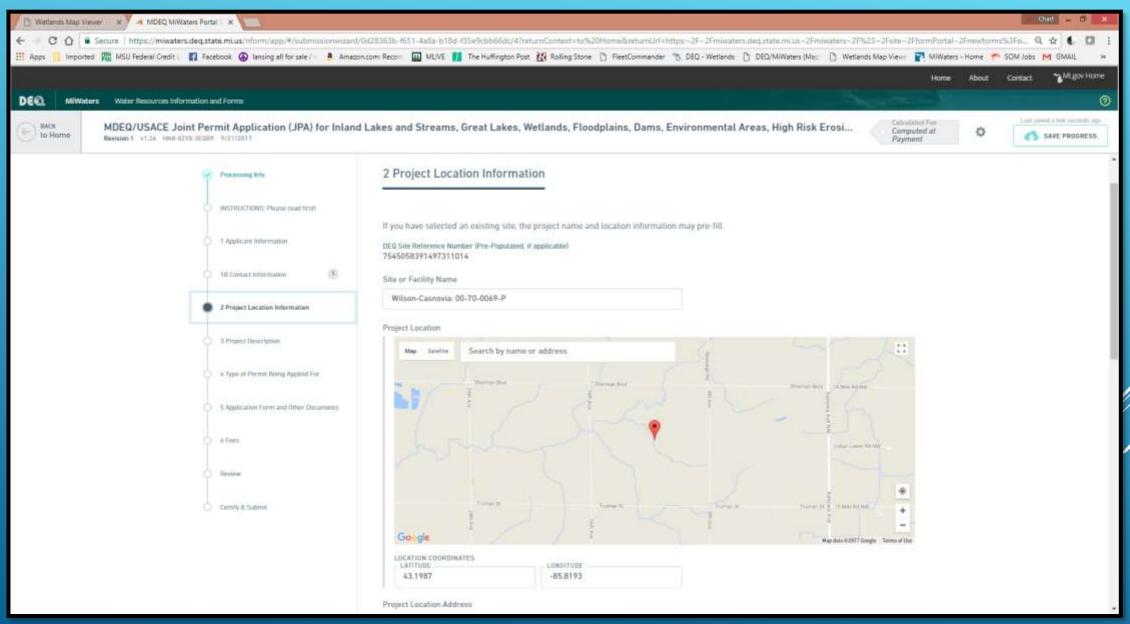




- ESTABLISHES THE USE OF LATITUDE/LONGITUDE COORDINATES FOR PROJECT TRACKING
- SPATIAL APPROACH ALLOWS GIS LAYER INTERSECTION TO SCREEN PROJECTS BASED ON PROJECT LOCATION
- SCREENING LAYERS CAN BE KEPT CURRENT BY LINKING DIRECT TO AGENCY SERVERS AND AGENCY MAINTAINED DATA
- KML/KMZ SITE DATA IMPORT AVAILABLE SOON

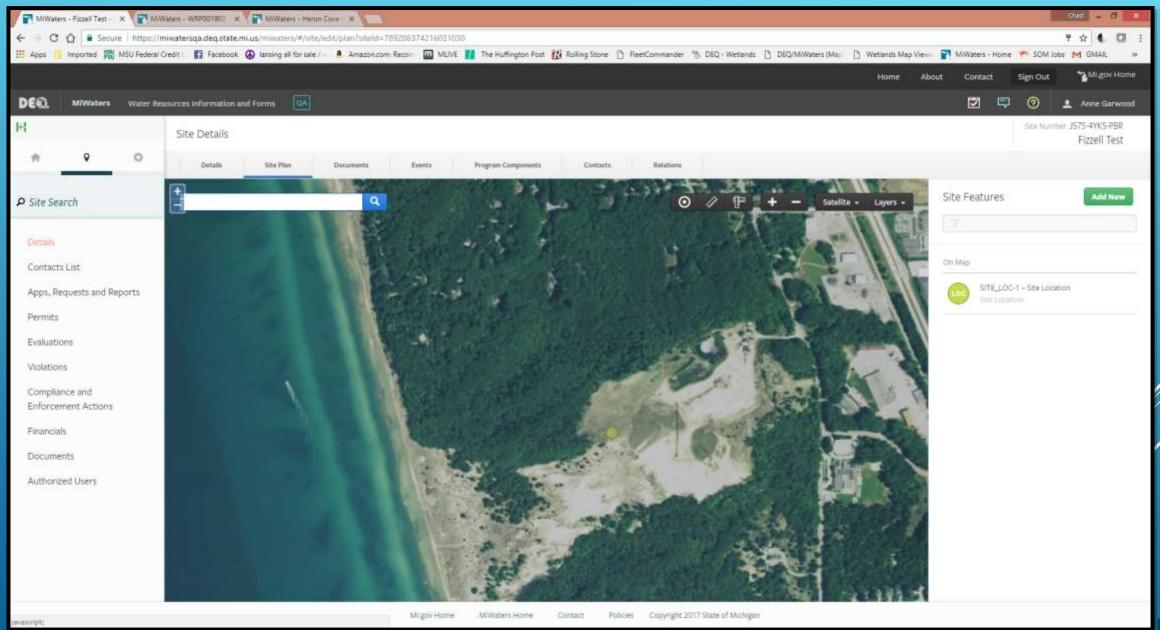


ESTABLISHING A NEW SITE



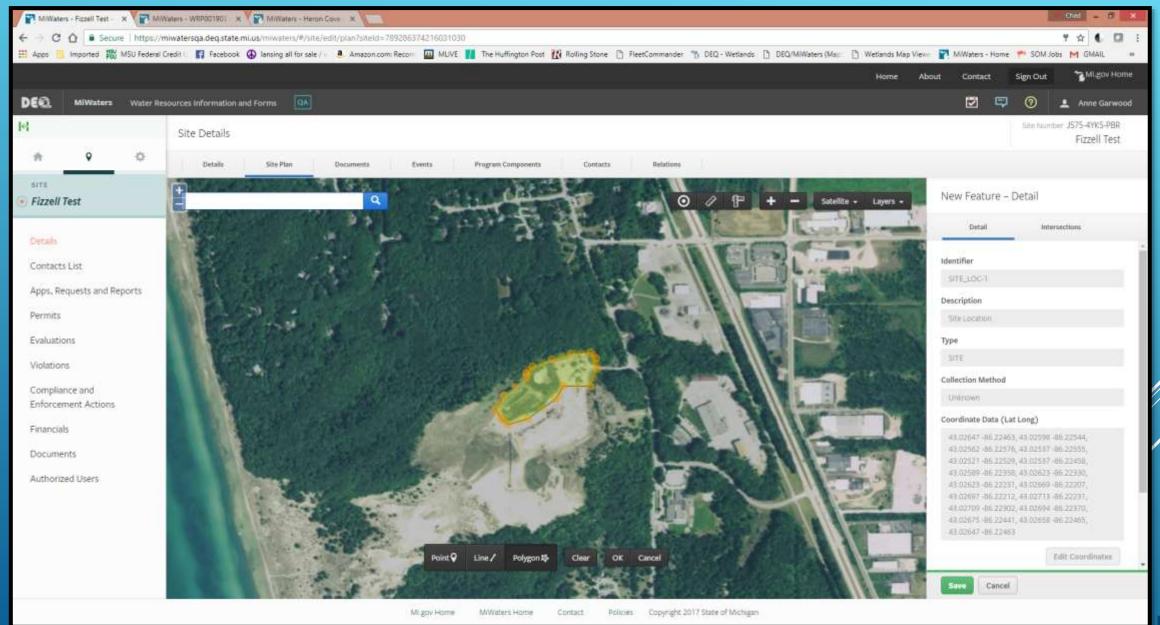


NEW SITE IN SITE EDITOR



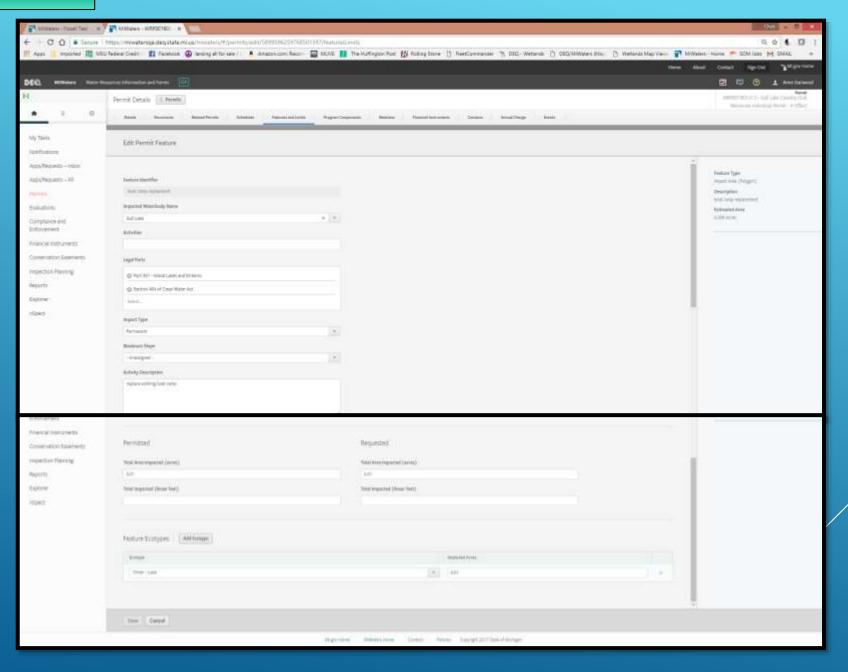


STAFF EDITING OF NEW SITE





SITE ATTRIBUTION – LEGAL PARTS AND ACTIVITIES





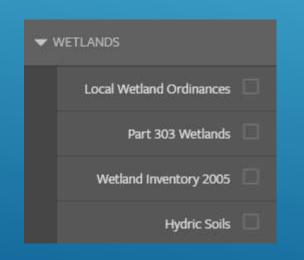
MIWATERS SITE EDITOR

GIS LAYERS AVAILABLE FOR SCREENING

▼ BASE			
	Counties		
	Ecoregions		
	Watershed Basins		
	Sections		
	Transportation		

▼ COASTAL				
	Critical Dune Area - Internal			
	Critical Dune Area - PUBLIC			
	High Risk Erosion Zones			
	Environmental Areas			
	Coastal Zone Management Boundary			

▼ [ENVIRONMENTAL	
	Contaminated Sites	
	DEQ Dam Inventory	
	Kermit PT	
	Kermit PY	
	Landfill (Active)	
	Landfill (Old)	
	Part 201 Sites	

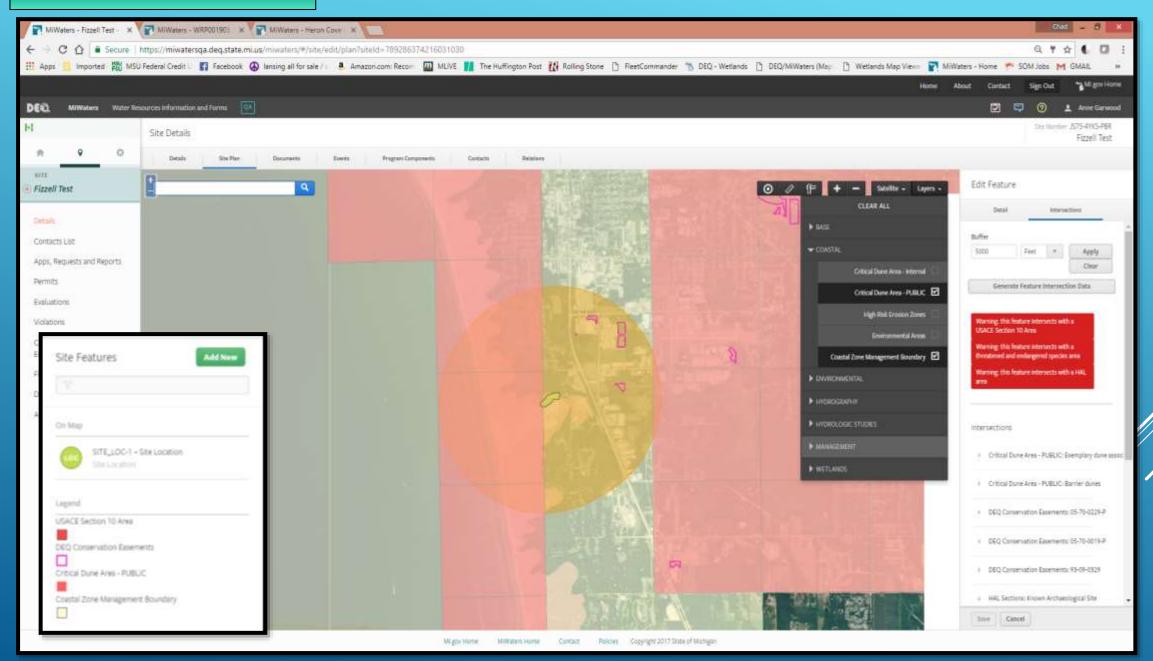


▼ MANAGEMENT			
GL Bottomland Conveyances			
GL Bottomland Preserves			
National Forest Land			
National Parks			
State Parks			
Submerged Log Recovery Area			
USACE Section 10 Area			
USFWS Refuges			
DEQ Conservation Easements			
Conservation and Recreation Lands			

▼ HYDROGRAPHY				
Approved TMDL Watersi	neds			
Cold/Cold Transitional Str	eam 🖂			
Designated Trout Stre	ams			
Federal Wild Scenic Ri	vers			
Inland Lake Bathym	etry 🗌			
Outstanding State Resource Wa	iters			
State Natural Ri	vers 🗌			
Trout L	akes			
USGS Streamflow Stat	ions			
Streams and Ri	vers			
Inland L	akes			
FEMA FIRM Pa	nels 🗌			
FEMA Flood Hazard Zo	ones 🗌			
Cisco Lakes 2	011			



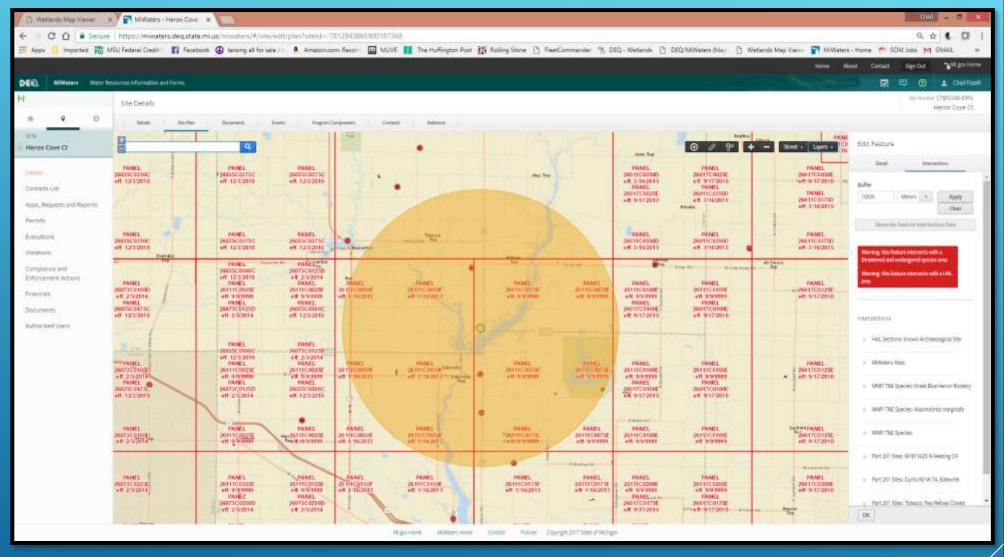
SPATIAL SCREENING OF SITE BUFFER

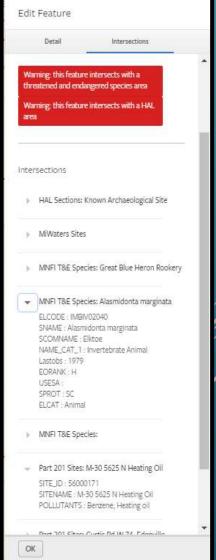




LAYER INTERSECTIONS

INTERSECTION RESULTS

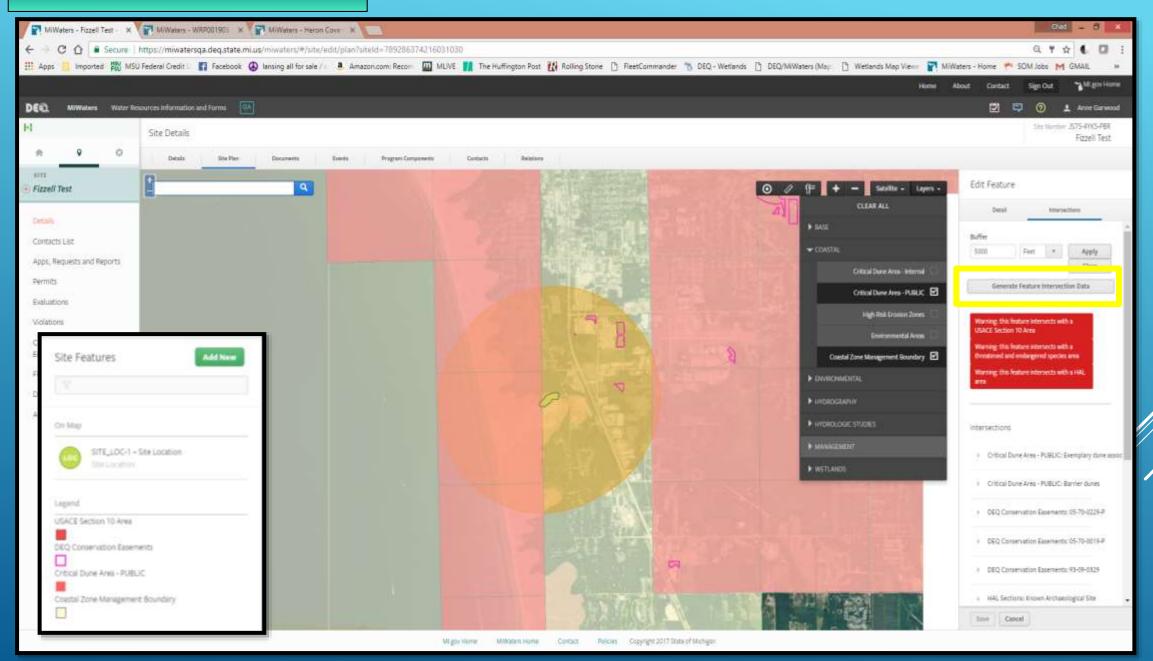






INTERSECTION EXPORT

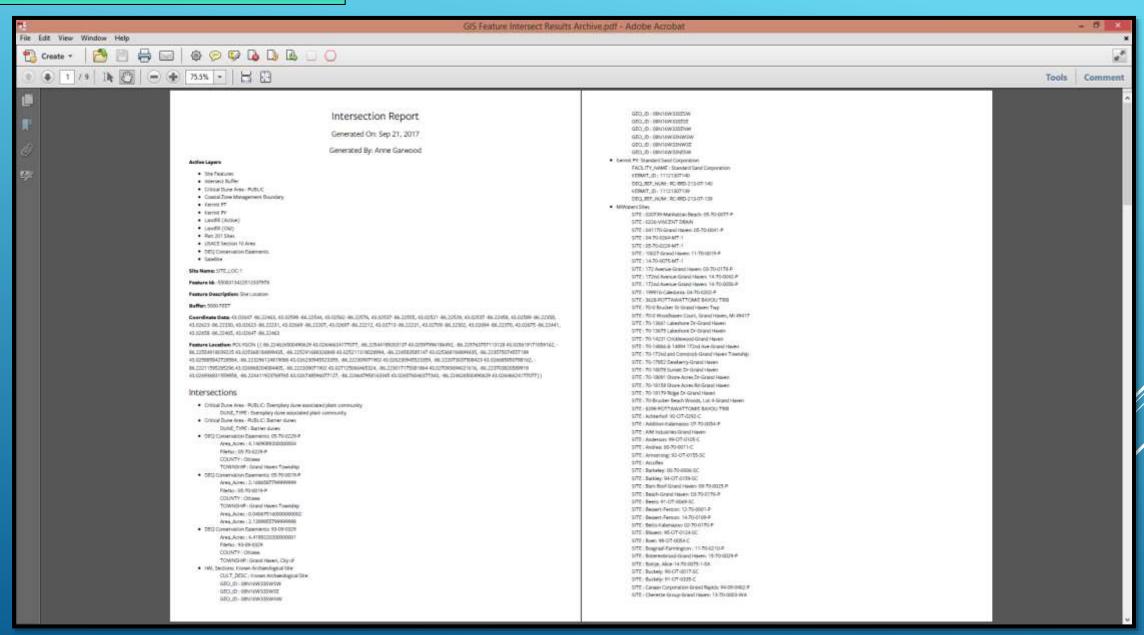
GENERATE FEATURE INTERSECTION DATA REPORT





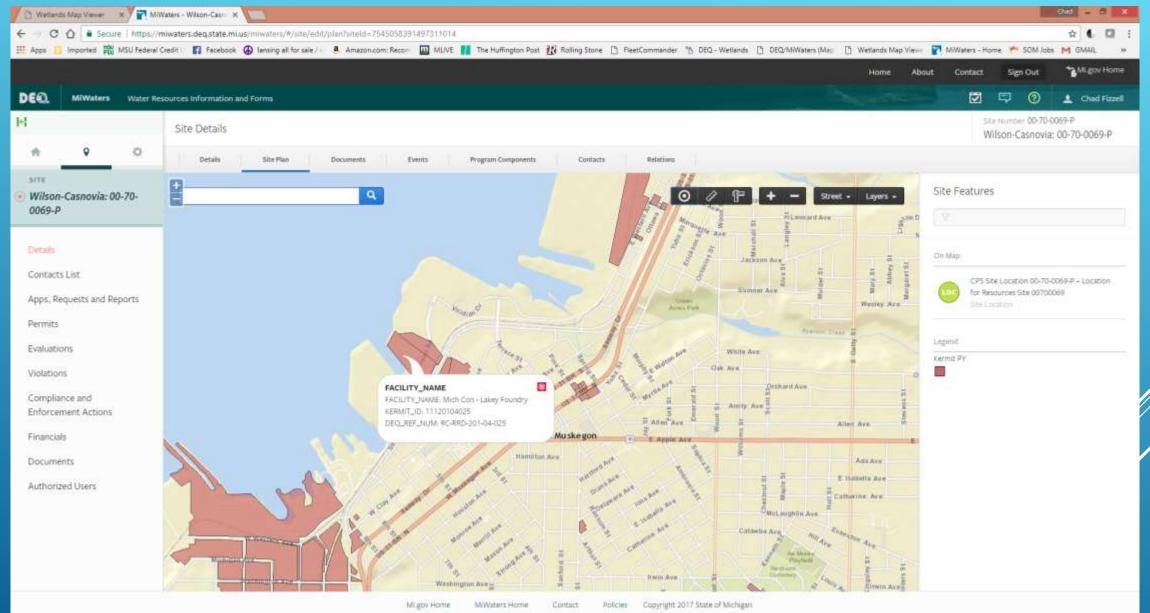
INTERSECTION EXPORT

GENERATE FEATURE INTERSECTION DATA REPORT





IDENTIFY TOOL

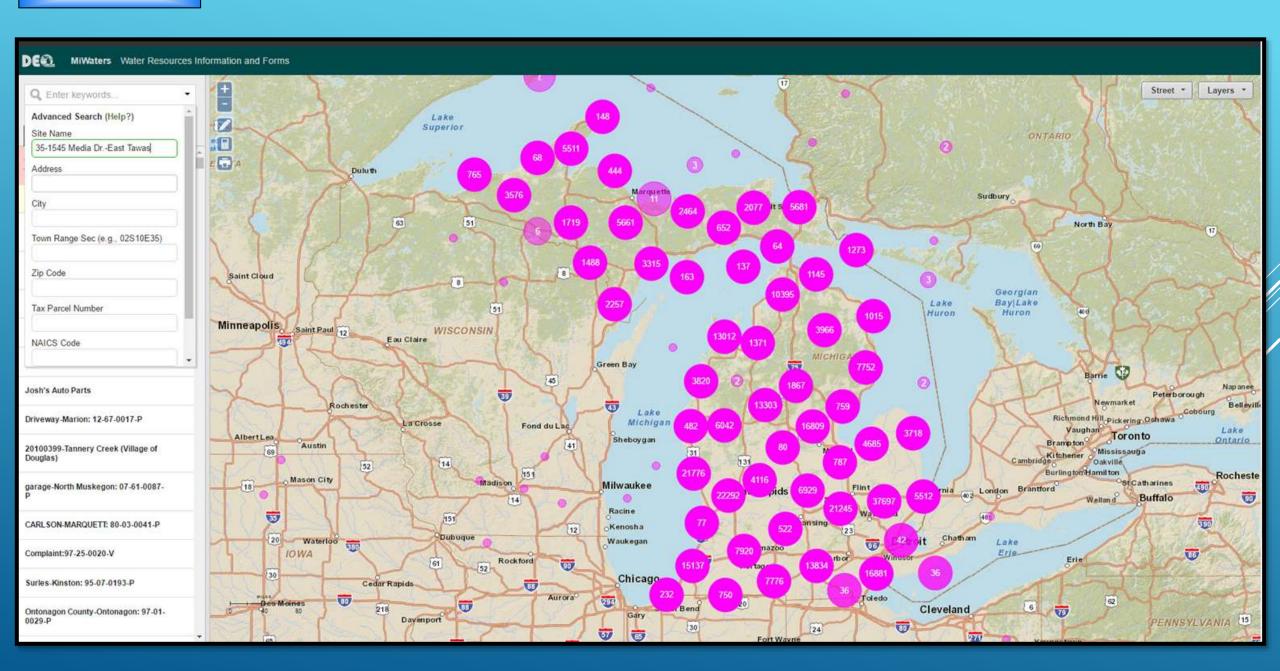




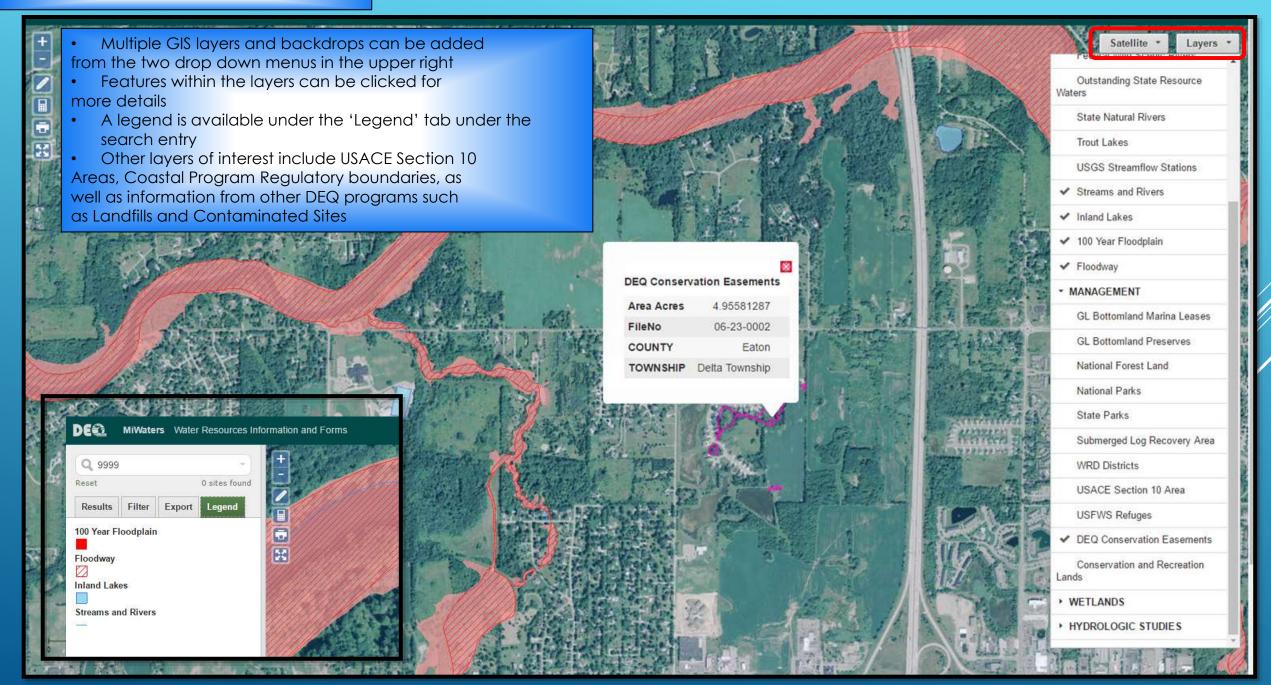
SCREENING TOOLS AVAILABLE TO EXTERNAL CUSTOMERS



SITE EXPLORER

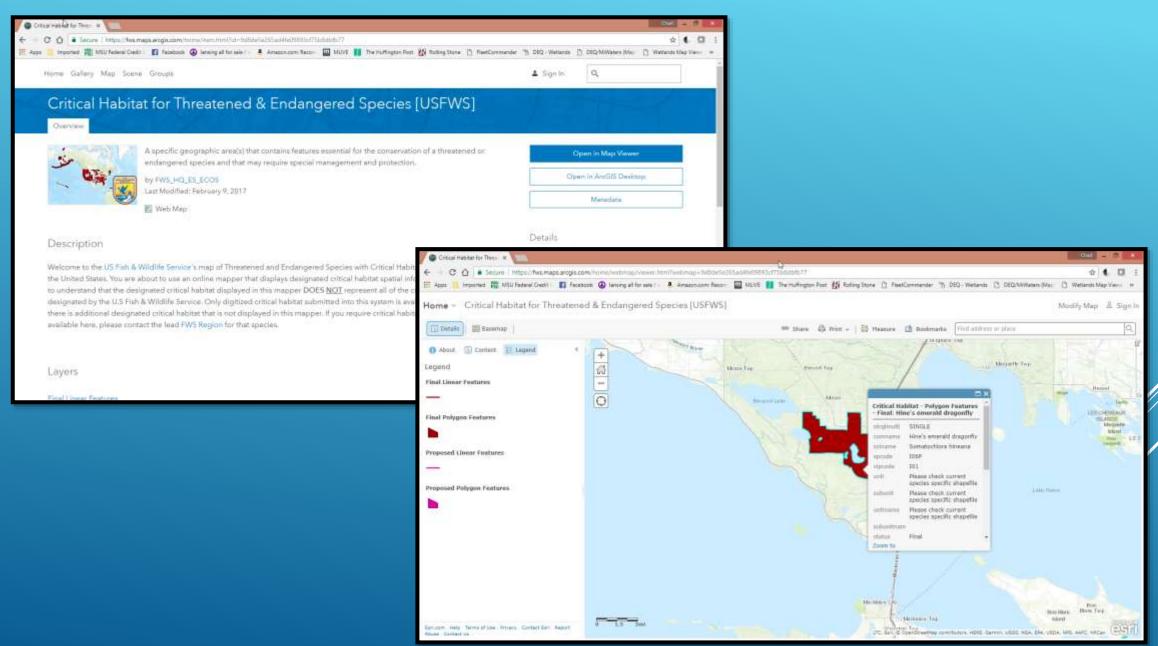


EXPLORING A SITE -- GIS LAYERS



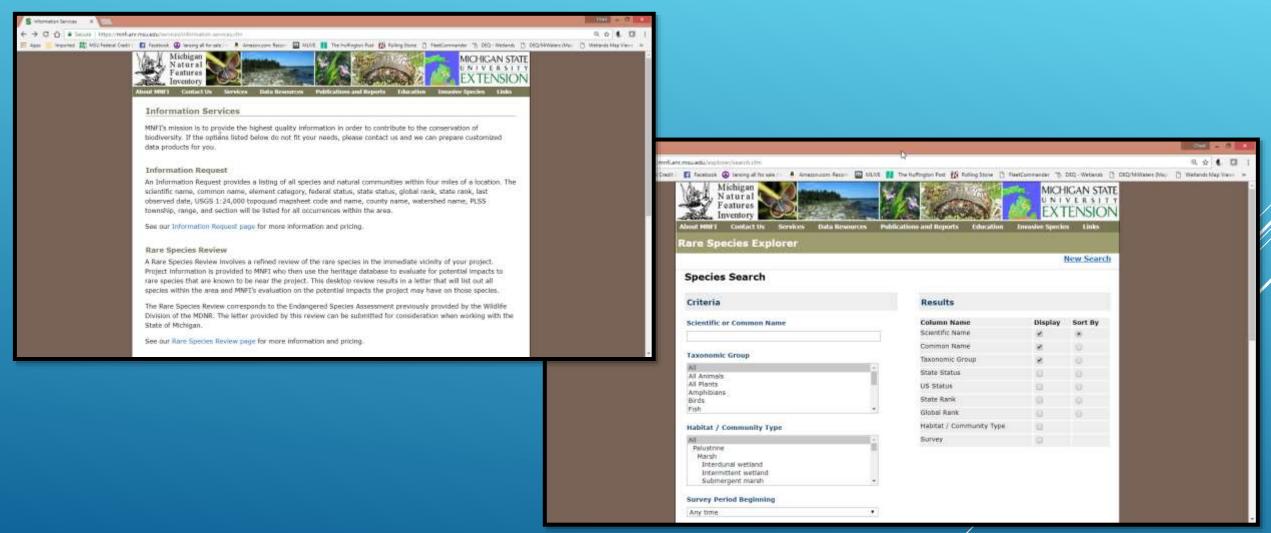
EXTERNAL SCREENING RESOURCES

USFWS CRITICAL HABITAT SCREENING TOOL





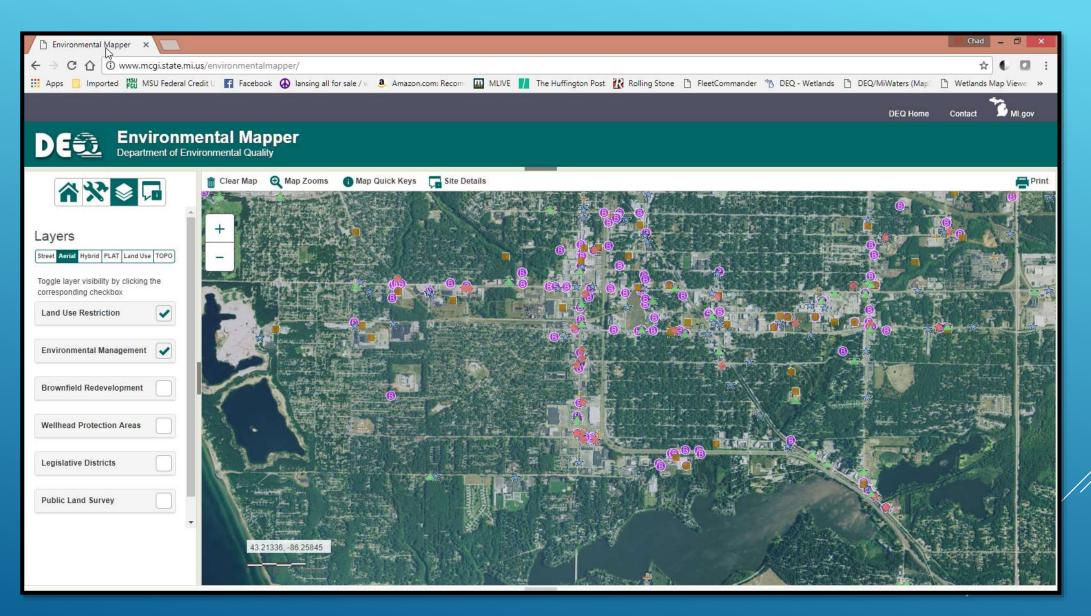
MNFI RESOURCE SCREENING





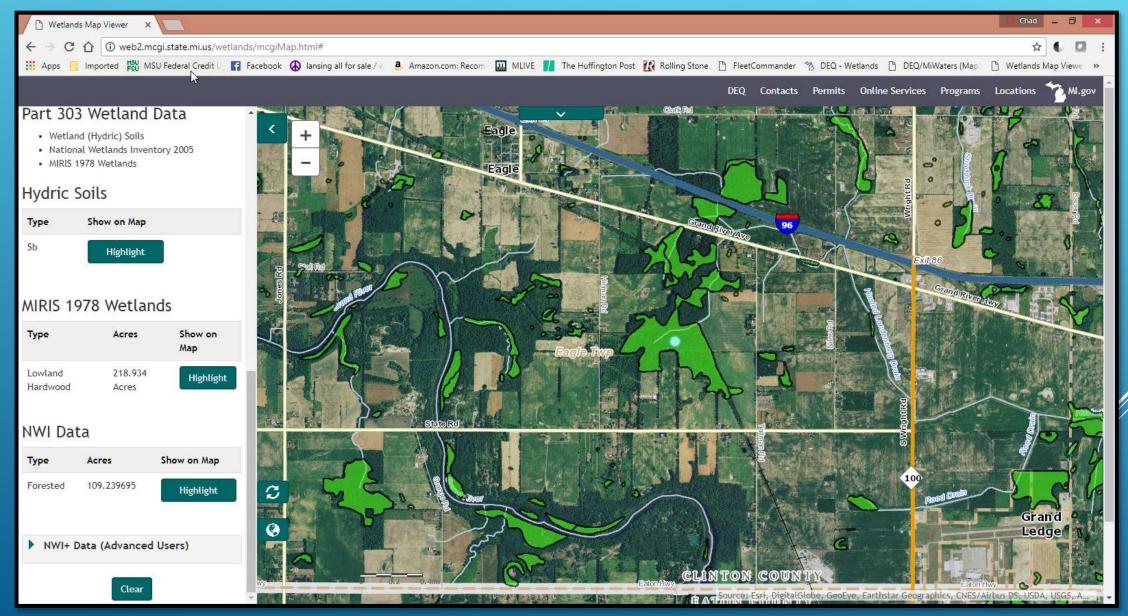
EXTERNAL SCREENING RESOURCES

DEQ ENVIRONMENTAL MAPPER





DEQ WETLANDS MAP VIEWER





PROJECT SCREENING &GIS

For SITE EXPLORER/EDITOR Questions:

Chad Fizzell fizzellc@michigan.gov 517-284-5533

Anne Garwood garwooda@Michigan.gov 517-284-5535

