Developing a Website to Communicate Tribal Wetland Importance

Esri Story Maps for Outreach





Presenter: Andy Robertson

Presentation Outline

- I. Saint Mary's University of Minnesota (SMUMN) & Stockbridge-Munsee Community (SMC)
- II. Project Background
- III. Project Goals
- IV. Project Update
- V. What We're learning
- VI. Next Steps



GeoSpatial Services @ SMUMN

- An Integration of Academic Apprenticeship and Professional Services (supports an M.S. of GIS program)
- Offices in Winona & Minneapolis, MN
- Focus in GIS & Wetlands:
 - Landscape-scale Wetland Mapping (NWI)
 - Functional Assessment
 - Wetlands in Watershed Planning/ Decision-Support





Stockbridge-Munsee Community

- "People of the Waters that are Never Still"

 a Band of Mohican Indians pushed from eastern seaboard halfway across the continent, moving several times and ultimately landing in NE Wisconsin.
- Community:
 - 1,200 members
 - led by a tribal council
- Water Resources Program
 - Wetlands
 - Water Quality






Project Background

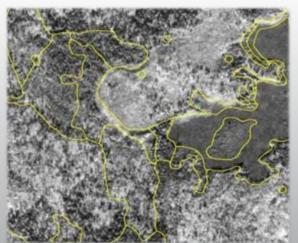
2012 - Wetland Inventory & Functional Assessment Project Completed w/EPA WPD Grant

1) Current Wetlands




2) Historic Wetlands

3) Potential Restoration Site Identification







4) Wetland Restoration



Water Resources Program Recent Work

- Reviewed Potential Restoration Sites
- Restoration Sites Monitored, Restorations Planned & Completed, & More Being Planned
- Continued Water Quality Monitoring at Several Locations
- Developing Land Owner Outreach Strategy for Rest. Sites





Communication/Outreach

- Initial Efforts Not Terribly Effective (*Council Meetings, Newsletters, etc.*)
- Found Social Media Platforms were Heavily Used to Discuss (Unofficially) Tribal Business
- Story Map/Website a Rich Communication Platform, Adaptable, Geographic-based Used to Target Those Not Attending Council Meeting
- EPA Wetland Program Development Grant Funding
- Collaborate w/ SMUMN
- Project Scoping Completed
- In Design Phase



Project Goals

Create Website with embedded Esri Story Maps to:

- Share SMC Water Resources Program <u>accomplishments</u> with tribal council and the public
- Provide <u>public access</u> to and <u>interactive use</u> of local wetlands GIS data
- Provide public access to <u>summary water quality data</u>
- <u>Educate</u> and <u>Engage</u> tribal members and the greater community on the importance of wetlands



Brief Website Demo

https://roger-meyer-kgdh.squarespace.com/





Website ...Still Loading

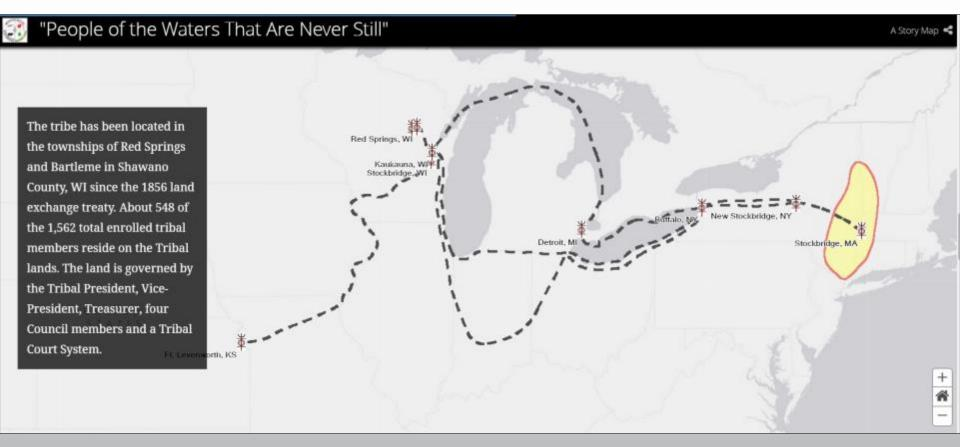
Five Major Sections

1. Home (built in SQUARESPACE [™])





2. Who We Are? (Tribal History – Timeline Story Map)





- 3. Water Resources
- Description of Program
- Water Resource Statistics
- Nonpoint Source
 Pollution
 Management
 Plan

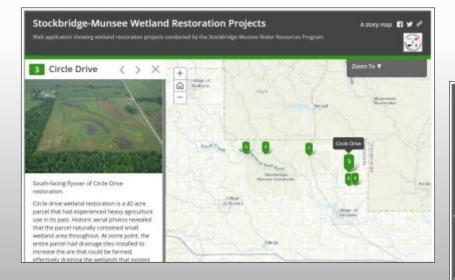




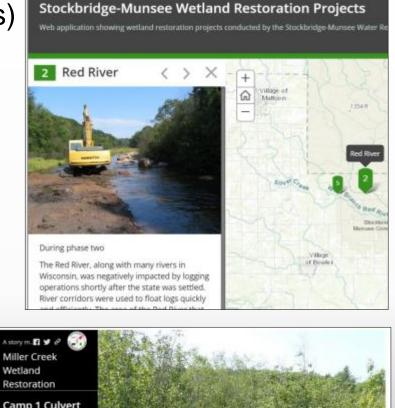
The Tribe's land base has a diverse variety of water resources,



- 4. Success Stories (Story Maps)
 - Wetland Restoration
 - Miller Creek
 - Restored Wetland Functions



Saint Mary's University OF MINNESOTA GEOSPATIAL SERVICES



5. How You Can Help

- Complete Our Survey
- Links To Partners
- Contact Us (direct form to email)

Name *		
First Name	Last Name	
Are you attending? *		
Who else is coming wit	h you? *	
Song suggestions?		
		4
	SUBMIT	



Learning Along the Way

- Organization & Wire Framing to Start
- Content is Critical!!!
- Design for Multiple Platforms
 - Consistently Check Phone After Desktop Changes



Next Steps

- Continue making edits
- Continue to get feedback
 - How to solicit it?
- Explore Testing
- Launch it
- Maintain/Transfer



Questions?

Contacts:

Andy Robertson

Executive Director, GeoSpatial Services Saint Mary's University of Minnesota aroberts@smumn.edu 507-457-8750

Angela Waupochick

Hydrologist Stockbridge-Munsee Community angelawaupochick@Mohican-nsn.gov 715-739-4818



