Wetlands Mobile & NWI – Version 2

Mitch Bergeson – Project Lead National Standards and Support Team Ecological Services U.S. Fish and Wildlife Service Madison WI

Wetlands Mapper – Flex Viewer

Wetlands Happer	• *
National Wallanda Inventory	nagary/Labels Tape Hills Tape E
	Available Layers
	B D Westands E E
i i i i i i i i i i i i i i i i i i i	Ripertan E
	Image Scale Image Year
a second se	Aveas of Interest Aveas of Interest Profile Profi
	Wetlands Plapping Status
	Dipital Data
DNITED STATES MANY AND	191
	- Sig.
Annual	
	ERMUDA
MEXIGO	
esta persona Herena Setal Vedical (M. 45.0225; EAU 44.1183)	

Wetlands Mapper – Flex Viewer

> Over 20 million polygons
> ~1,000 unique users /day
> ~500 maps downloaded/ day
> ~100 data downloads/day
> states and watersheds

ational Wetlands Inventory

Westlands

Westlands

Kupertan

Kapping

Kupertan

Kapping

Kupertan

Kapping

Kupertan

Kuper

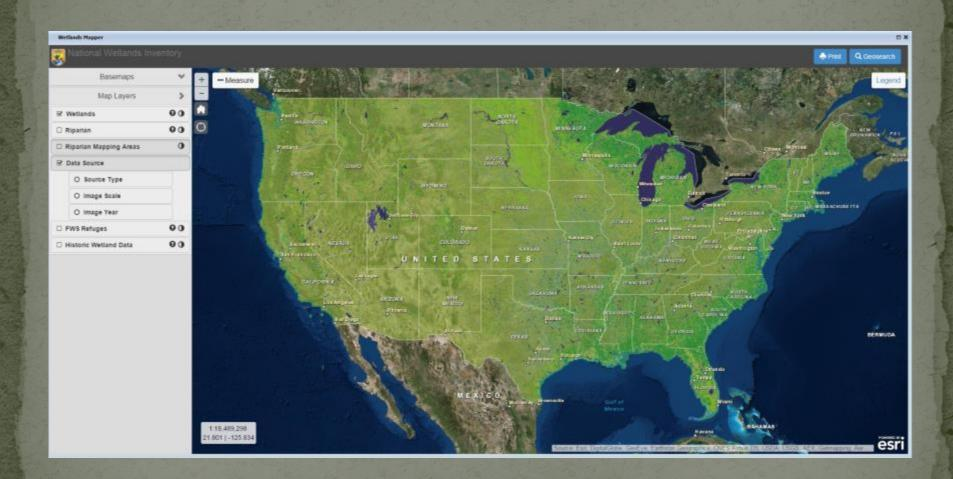
the Date

Available Layers

BERMUDA

Wetlands Mapper – Flex Viewer

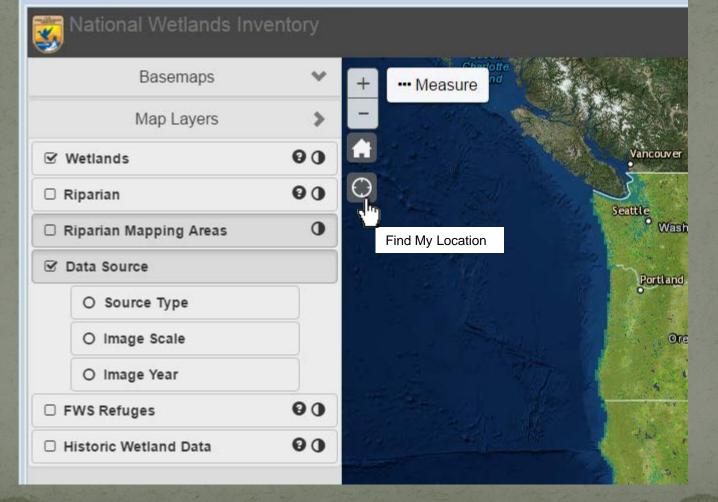






- Same functionality
 - Navigate, Identify, Print, Download
- Allows for use in Field
- Leverages GPS functionality

Wetlands Mapper





NWI – Version 2

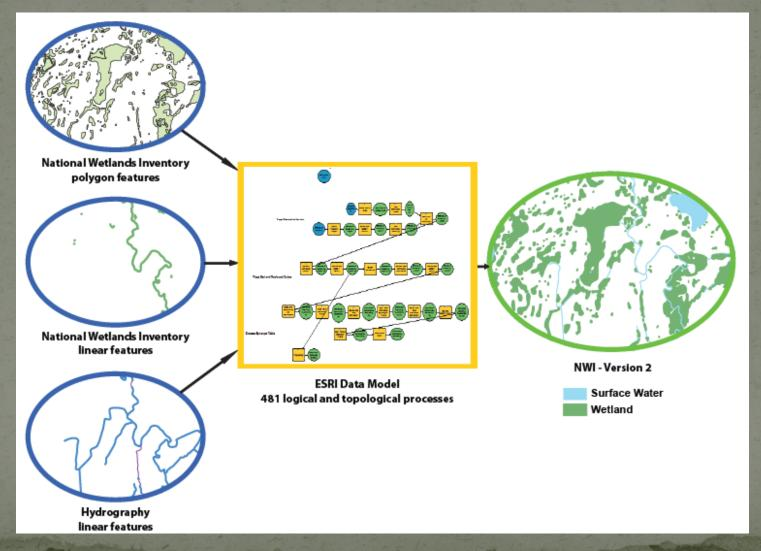


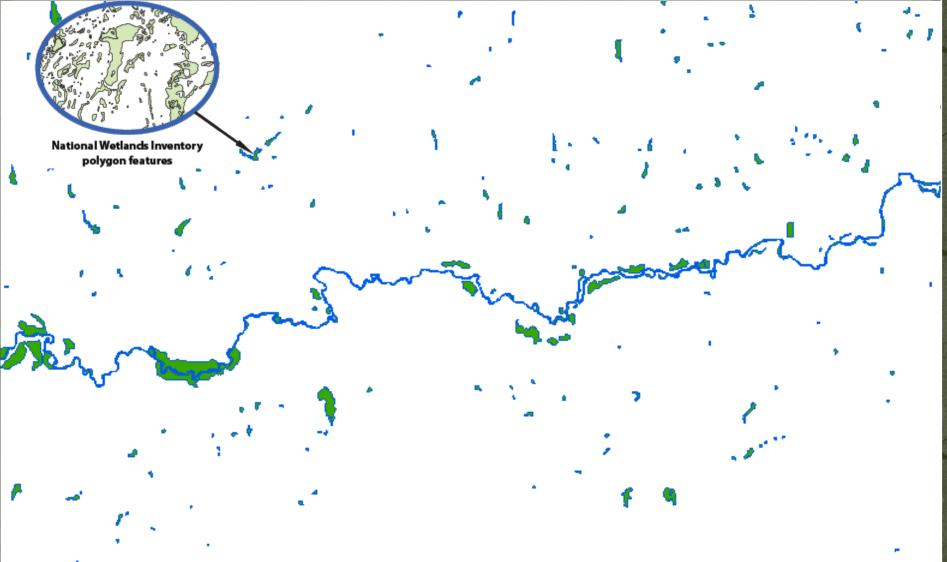
NWI – Version 2: What

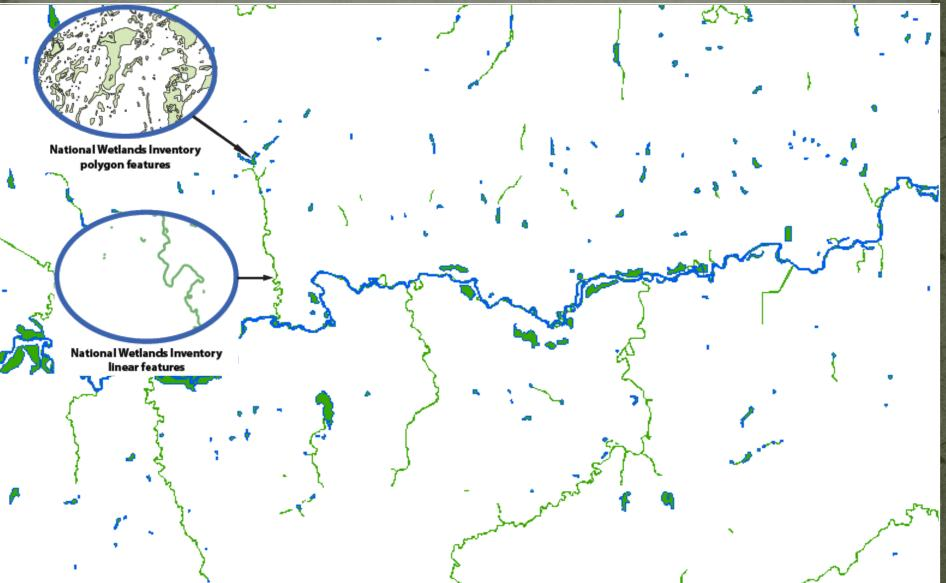
Provides more inclusive geospatial data of all wetlands and surface water features.

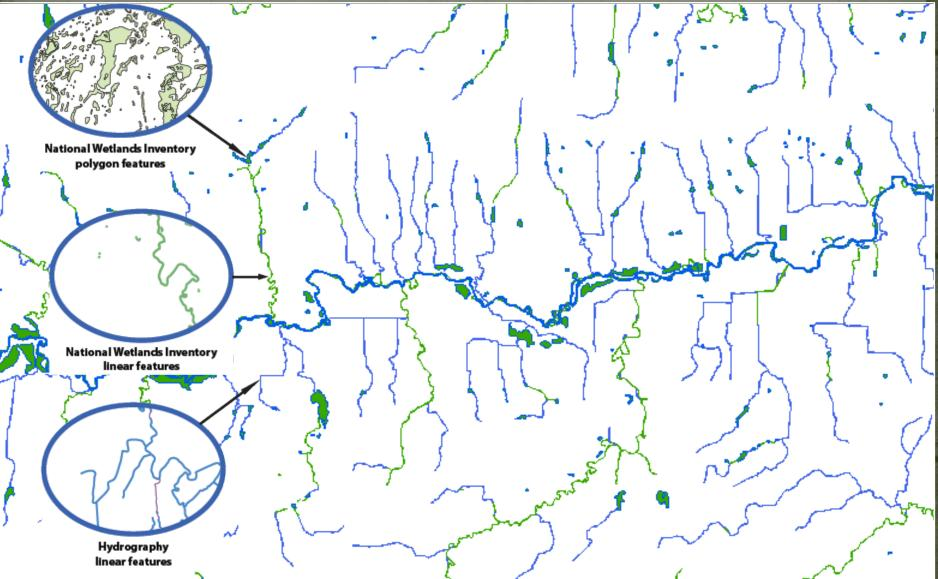
NWI – V2 is mostly a '**derived**' dataset that depicts all surface water and wetland features in a single feature class

Retains the wetland and deepwater polygons from NWI
Reintroduces linear wetland features orphaned from original NWI hardcopy maps by converting them to narrow polygonal features
Supplements the dataset with buffered hydrographic linear data that were missed by NWI mapping or to complete segmented connections
Applies the Cowardin classification system to provide consistent ecological descriptors (2nd Edition, 2013).











NWI V2 – Wetlands Mapper

Available Lavers

🖬 🖬 Riplantan 🔛 💽 🗎 🖩 Riplantan Mapping Amag

Annas of Intervent 🖬 M 🖬 Fills Kelluge 📓 M 📑 Historic Methand <u>Data</u> 🔒

> ce Waters and Wetlands Intuarise and Marine Deepsater

Eituarine and Harine Wetland Freithuster Emergent Wetland Freithuster Forested/Strub Wetland

Surface Waters and Wetlands Mapping

esri

Stephingter Fond

liverine

Status

Digital

🖬 🐼 Surface Waters and Wetlands 🖬 🚺

National Wetlands Inventory - V2

U.S. Fish and Wildlife Service

200 at

- Same functionality as original Wetlands Mapper
- HTML 5 Platform
 - Allows for access by mobile devices
- 'Jump To' functionality to toggle between NWI V1 and V2 mappers/datasets
- Access to over 32 million surface water and wetland polygons
- Release planned for May

http://www.fws.gov/wetlands/Data/Wetlands-V2-Product-Summary.html

Lat: 30.9674, Ligi -67,9879

 http://www.aswm.org/wetland-science/wetlands-onestop-mapping/wetland-mapping-consortium



National Wetlands Inventory Version 2 – Surface Waters and Wetlands

Wednesday, March 30, 2016 - 4:30 p.m.-5:00 p.m. ET

View Webinar


PRESENTER

Mitch Bergeson, U.S. Fish & Wildlife Service



Part 5: Presenter: Mitch Bergeson, U.S. Fish & Wildlife Service





Part 6: Presenter: Mitch Bergeson, U.S. Fish & Wildlife Service

National Wetlands Inventory New and Coming Soon

- 2nd Edition of Classification of Wetlands and Deepwater Habitats of the United States August 2013
- Data Collection Requirements and Procedures for Mapping Wetland, Deepwater and Related Habitats of the United States (version 2) August 2015
 - NWI Map Code Diagram
 - NWI Water Regime Restriction Table
- U.S. FWS Wetlands email List-serve
- New Wetlands Data Verification Toolset Arc 10.3.1
- Improved Wetland Code Interpreter
- FWS Wetlands Reports geospatially linked
 - All Wetland Reports have geographical footprint
 - Discoverable via the Wetlands Mapper
- Wetlands Status and Trends of the Conterminous U.S.
 - 2009 2019
 - Data collection starts 2017
 - Report published 2020