New Jersey DEP

PERMITTING DURING THE PANDEMIC



shutterstock.com - 795398752





Land Use — What We Do

- DLUR is responsible for reviewing proposed activities for compliance with the following:
 - > Freshwater Wetlands Protection Act Rules
 - Coastal Zone Management Rules
 - Flood Hazard Area Control Act Rules and
 - > Tidelands Act





your portal to e-government services



Welcome to New Jersey Department of Environmental Protection's Online Business Portal

The NJDEP Online system can be accessed via the myNewJersey Portal at https://www.nj.gov or accessed directly from this page by selecting 'Log in to NJDEP Online'. You will be required to have a myNewJersey Portal account in order to access NJDEP's online services. If you do not have a myNewJersey Portal account you will be able to create one during the registration process. You will also be able to use this same myNewJersey account to access other services provided by other New Jersey Departments.

NJDEP Online offers 2 different types of services, Non-registered and Registered:

- Non-registered Services do not require NJDEP
 Online or myNewJersey account creation and can
 be accessed without logging in:
- Registered Services require users to create a NJDEP Online and myNewJersey account:
- <u>Pay a Paper Invoice</u> (Certain invoice types are not available for online payment)
- Documents and Forms
- Pay for a License
- Pesticide Product Registration
- Saltwater Angler Registration
- Request a Waiver
- Vehicle Registration Renewal (Recommended renewal method for companies with 10 or fewer vehicles)

<u>View Registered Services</u> (You must be logged in to use these services)

Already a Registered User?

Login to NJDEP Online

Some NJDEP Online services have associated fees. A Visa, MasterCard, Discover, American Express credit card, or a valid checking account is required for online payment of the required fees.









Forgot your password?

New User?

Please read the following instructions carefully before continuing:

> Registration Instructions (PDF - 1.27MB)

Request Access to NJDEP Online

For use with Microsoft Internet Explorer 11, Mozilla Firefox 34 or later

Navigate using menu NOT back arrow on your browser

MICHAY NOSSOU III. LINGA DONAII (LIZANIA)

erver: Server_2

1 - Instructions

- 2 Application Name
- 3 Project Description
- 4 Site Information
- 5 Permit Scope -General
- 6 Fee Summary
- 7 Permit Details -General
- 8 Contacts
- 9 Attachment Upload
- 10 Certification
- 11 Payment

Please Note

You may click on a previously visited page (above) to navigate back to that screen.

APPLICATION NAME

Please provide a name for the permit application. This application name should be specific enough will be displayed on My Workspace under the list "My Services - In Progress" or "My Services - Suparticular application.

*Application/Project						
Name:						
Description:						

* Required

Project Description

Please complete the following questions regarding the proposed project. Please visit the Division's website at http://www.nj.gov/dep/landuse/ for more information pertaining to the types of permits.

Do you know what permit you are applying for?



Project Description:

Briefly describe the proposed activities to be conducted within Areas regulated by the Division of Land Use Regulation (DLUR)?


This project will include the construction of a new cellular communication facility including monopole, equipment compound and access drive.

Access drive will disturb an isolated wetland.

Have any Land Use permits been issued for this site?



Please list all File Numbers:



Site Information Page

Location of the Project Address (not mailing address)

*Location Address: *Line 1:		
Line 2:		
Line 3:		
*City:		~
*State:	New Jersey	~
*Zip Code:		

*Block and Lot:

☐ I certify that a valid block/lot combination does not apply.

Row	*Block	*Lot	*County	*Municipality	Remove
1	701	6	Mercer	Trenton City	

Add Row

Add Range

Coordinates

X Coordinate	Y Coordinate	Coordinate System
562228.92	670672.19	01 - NJ State Plane (NAD83) - USFEET

Map Location

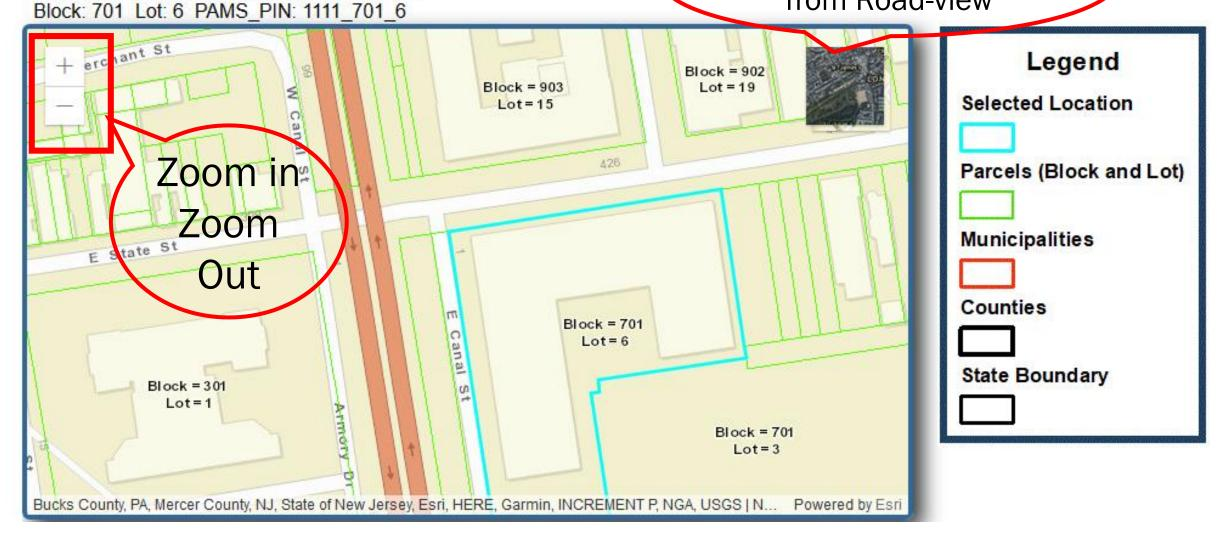
Launch NJGeoWeb

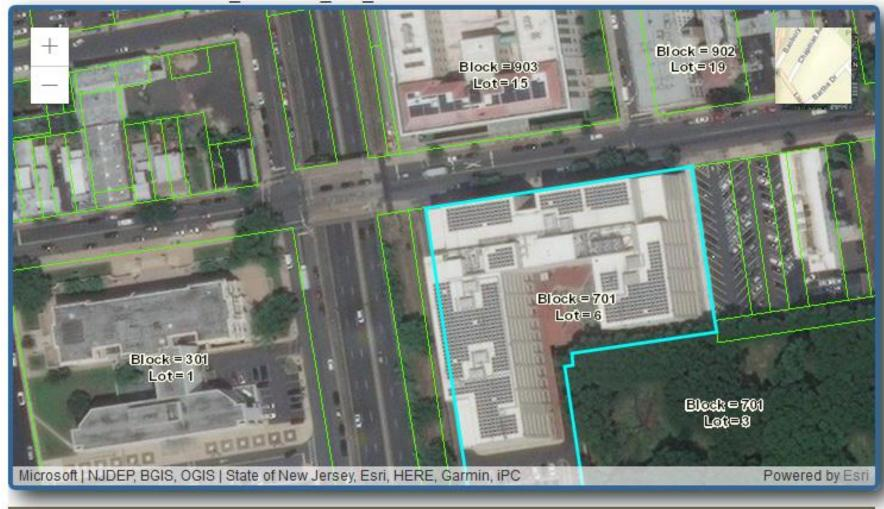
Clear All Fields

Site Information Page

County: MERCER Municipality: Trenton City

Switch to Aerial view from Road-view





Legend Selected Location Parcels (Block and Lot) Municipalities Counties State Boundary

NJ State Plane Coordinates (NAD83) - Easting(X): 419768.29, Northing (Y): 505403.05

Set Location

Undo Location

*Coordinates

*X Coordinate	*Y Coordinate	Coordinate System	
562228.92	670672.19	01 - NJ State Plane (NAD83) - USFEET	



Questions

???