IOWA STATE UNIVERSITY College of Engineering College of Agriculture & Life Sciences College of Liberal Arts & Sciences

Farmed prairie potholes – opportunities and challenges





Amy Kaleita Hydrology



Michelle Soupir Water Quality



Andy VanLoocke Crop Development



Emily Heaton Energy Crops



Steven Hall Biogeochemistry

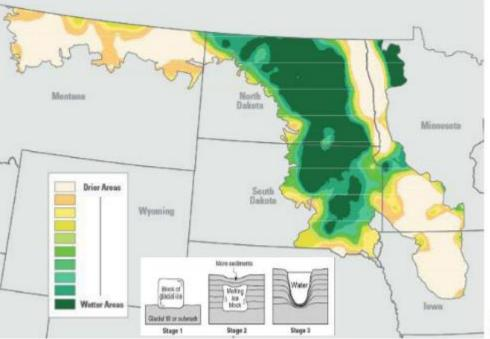


Adam Janke Wildlife

Prairie Pothole Region

An expansive, deglaciated agriculturally-dominated, wetland-heavy region of southern Canada and northcentral Midwestern US.

Enclosed depressions that often retain water for some portion of the year







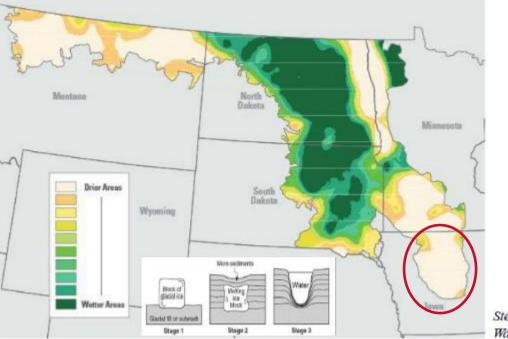
2

Stevens and Salman, 2015. Wade, 2013.

Prairie Pothole Region

An expansive, deglaciated agriculturally-dominated, wetland-heavy region of southern Canada and northcentral Midwestern US.

Enclosed depressions that often retain water for some portion of the year








Stevens and Salman, 2015. Wade, 2013.

Hydrology Basics

- 44% of Des Moines Lobe drains to potholes
- Ponding causes crop loss
 - 3-5 days of ponded water drowns young row crops
- Inflows: rainfall, runoff, and interflow
 - Rising water table appears to have little influence
- Outflows: evapotranspiration, overflow, surface drainage, and infiltration



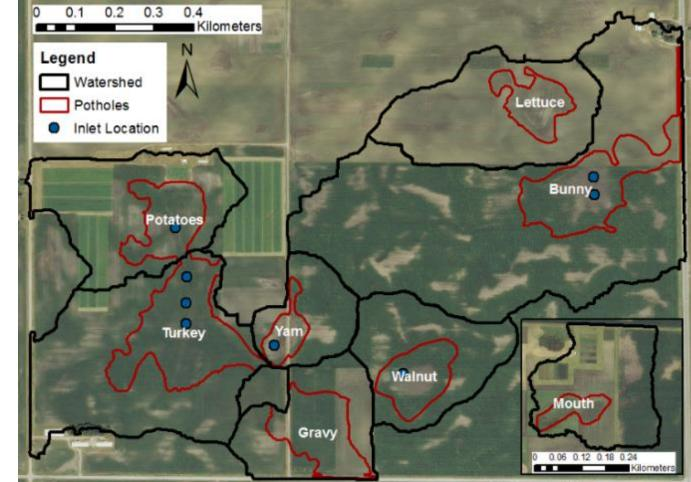
Subsurface Drainage

- 95-99% of potholes in Iowa are drained
- Earlier work on water balance
 - Did not estimate infiltration
 - Did not account for any "diminished capacity" of the drainage system (partial clogging; back-up)
 - Ignored surface risers

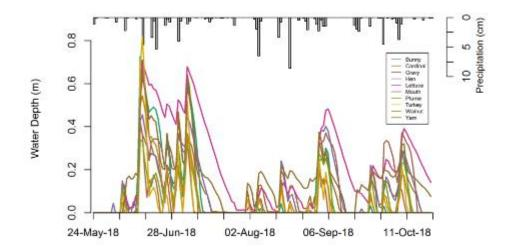


Study Site (2016-present)

- Two+ HUC-12 Watersheds
- Varying levels of subsurface drainage (none to intense)
- Varying levels of surface inlets (none to three)
- Seven conventional C/S management; one CRP



Every pothole flooded.



Pothole		Bunny	Gravy	Lettuce	Mouth	Potatoes	Turkey	Walnut	Yam
2016 (Medium)	Inundation Days	13	5	55	35	4	6	15	
	Days Monitored	173	173	173	173	173	173	173	
	Inundation Percent	8%	3%	<mark>32%</mark>	<mark>20%</mark>	2%	3%	9%	
2017 (Dry)	Inundation Days	2	0	1	11	0	2	3	48
	Days Monitored	171	171	171	171	171	171	171	171
	Inundation Percent	1%	0%	1%	6%	0%	1%	2%	<mark>28%</mark>
2018 (Wet)	Inundation Days	40	18	123	52		24	40	115
	Days Monitored	148	148	151	165		148	151	151
	Inundation Percent	<mark>27%</mark>	12%	<mark>81%</mark>	<mark>32%</mark>		16%	<mark>26%</mark>	<mark>76%</mark>

Sometimes for a long time.

- Over half of the ponding events were 2 or less days, but ...
- Two events (both 2018) were over 50 days
- 6 of 8 potholes had at least one event of 5 or more days in two of the three years

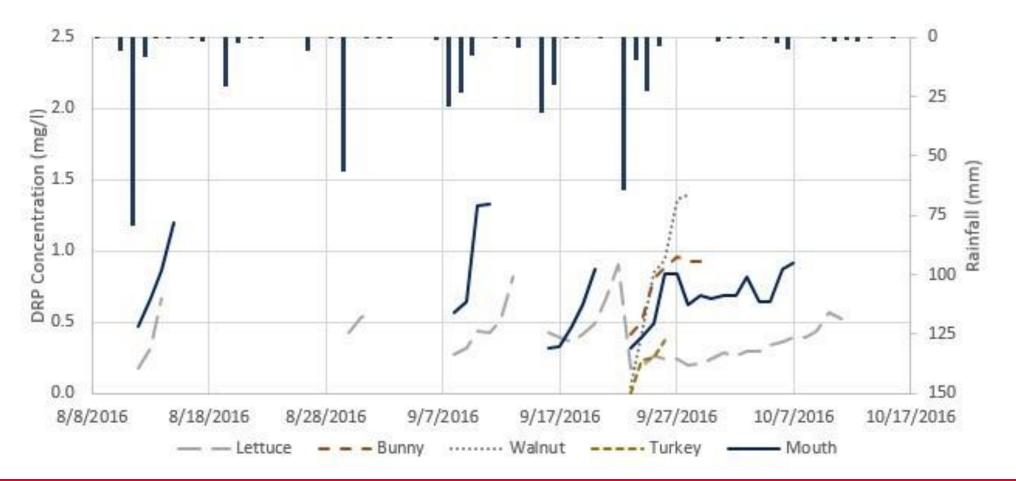




Nitrate flushed into the potholes in early season events.

- 20 multiday events
 - Concentrations high in early season "first flush" conditions
 - Concentrations low in later-season events.
 - 17 had nitrate reduction (and 2 were non-detects throughout)

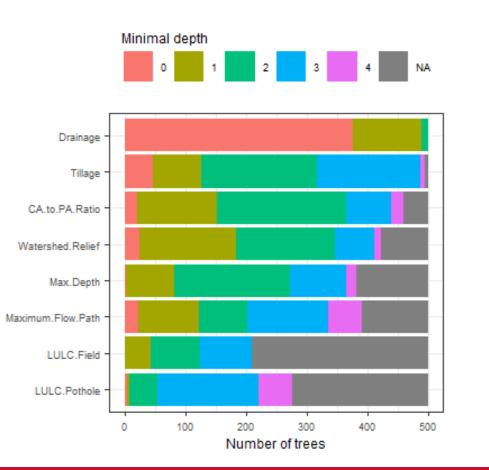
Dissolved reactive phosphorus concentration increased over the course of an inundation event

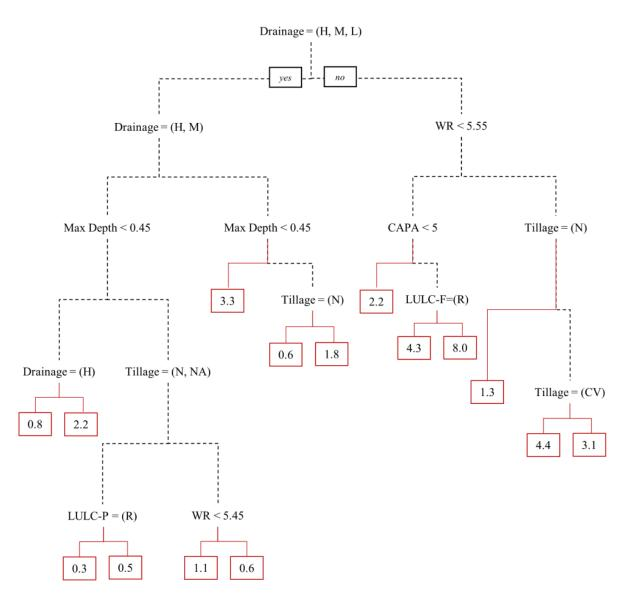


Modeling Pothole Inundation

- AnnAGNPS models for six potholes to generate longer-term dataset (25 years) of daily inundation estimates
- Look at changes to
 - Drainage intensity (no subsurface drainage, subsurface drainage with and without surface inlets)
 - Land cover in the pothole (cropped or retired)
 - Land cover in the microwatershed (cropped or retired)
- Develop a "risk metric" that incorporates probability of drowning the crop, of being too wet to plant or harvest

Building a Risk Assessment Tool





User Manual

1. Enter your County

Story

2. Enter a personal field ID

MyFieldID

3. What is the land use of the pothole?

Orn-Soybean Rotation

O Perennial Cover (Conservation Reserve, Grassed, etc.)

4. What is the land use of the field?

Orn-Soybean Rotation

O Perennial Cover (Conservation Reserve, Grassed, etc.)

5. Specify existing drainage

No drainage 🔹

6. Specify current tillage

Conventional

Co



Funding from: US FWS via IDNR US EPA Region 7 Wetlands Program USDA NIFA Iowa Nutrient Research Center Leopold Center for Sustainable Agriculture



Amy Kaleita, <u>kaleita@iastate.edu</u> <u>https://bnahkala.shinyapps.io/ppmst/</u>

