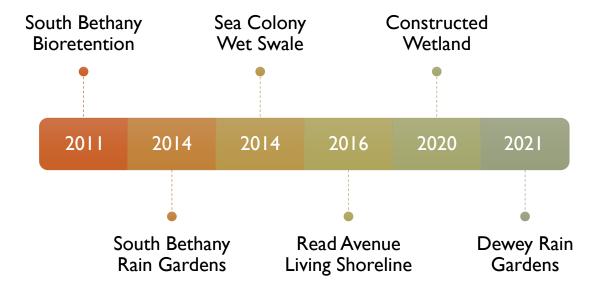


10 YEAR **PARTNERSHIP**

IMPROVING WATER **QUALITY AND ENHANCING** DELAWARE **HIGHWAYS**











SOUTH BETHANY BIORETENTION FACILITIES – SR I - 2011



Photo Credit: Center for the Inland Bays

- Project Partners: Town of South Bethany, DelDOT, Center for the Inland Bays (CIB), University of Delaware
- Funding Sources: Water Quality Improvement Grant, Town Funding In-Kind Match from DelDOT and CIB
- Estuary Program Benefit: Nutrient Reductions
- DOT Benefits: Enhancing the Highway




SOUTH BETHANY RAIN GARDENS AND BIORETENTION

2014



Photo Credit: Center for the Inland Bays





READ AVENUE LIVING SHORELINE – DEWEY - 2016

- Project Partners: Town of Dewey, DelDOT, Center for the Inland Bays (CIB), DNREC, FHWA
- Funding Sources: FHWA Coastal Green Infrastructure Grant, DNREC Strategic Fund for Adaptation Grant, In Kind Match from Project Partners
- Estuary Program Benefit: Nutrient Reductions
- DOT Benefits: Stormwater Management, Flood Resiliency




ANCHORAGE CANAL CONSTRUCTED WETLAND- SR I - 2020



Photo Credit: DelDOT

- Project Partners: Town of South Bethany, DelDOT, Center for the Inland Bays (CIB), University of Delaware
- Funding Sources: FHWA
 Transportation Alternatives Funding,
 Town and Sea Colony (Sponsor) Funding,
 DelDOT Funding In-Kind Match from
 DelDOT and CIB
- Estuary Program Benefit: Nutrient Reductions
- DOT Benefits: Enhancing the Highway,
 SW Management, Bicycle Facility





After exploring the site or utilizing the mapping tools, we invite your feedback. Please email comments and questions to Ellen Bryson at bryson.ellen@epa.gov or by visiting the Contact Us page.





The Watershed Resources Registry is a partnership project supported by EPA Region 3's Water Protection Division through its Office of State and Watershed Partnerships. Copyright © Watershed Resources Registry 2021

SHARING POTENTIAL OPPORTUNITIES

- Delaware WRR was created in 2017
 - It is an interactive mapping application that can be used to:
 - Identify environmental resources in a project area
 - Assess and compare potential mitigation projects
 - Print Location details reports
 - Find and identify candidate locations for mitigation
- Currently 6 States have developed WRR's
- https://www.watershedresourcesregistry.org

Wet and Resionation	
Wetland Reservation	j
Riparian Restoration	
Epariar Preservation	
Upland Restoration	
Upland Preservation	
Stormwater Restoration	
Stormwater Prescryation	
Attachment	
Click here to aplace image tile. (<10MB)	
Attachment 2	
Click ham to upload image file (<10MB)	



THANK YOU!