







# Nevada's Wetland Program

2023 EPA Region 9 Wetlands Meeting

March 2, 2023

**Presented by:** 

Chantal Iosso Wetland Program Coordinator



# **PRESENTATION OUTLINE**

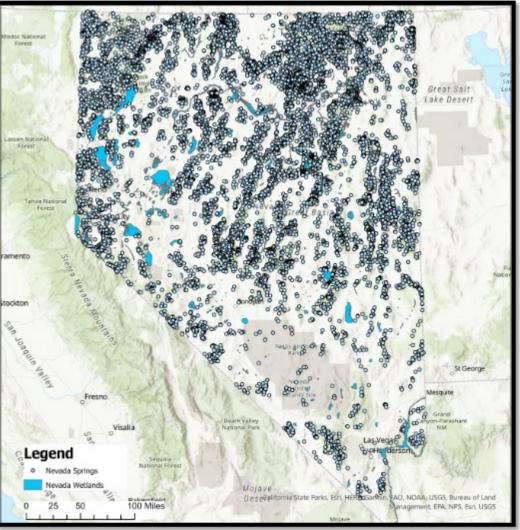
- Overview of Nevada wetlands
- Nevada's Wetland Program Plan
- WPDG funded projects
  - WetBar
  - Spring surveys
  - Wetland species
  - WPP updates
- What's next?
- Wetland program partners



# **NEVADA WETLANDS**

### **AN INTRODUCTION**

- Driest state (~9 in/yr precip)
- Wetlands in NV include seeps, springs, riparian zones, saline lakes, marshes, and seasonal wetlands like ephemeral streams, playas, vernal pools, etc.
- >27,000 springs
- 2.9 million acres of wetlands
- <5% of NV by area, used by >75% of the species.





# **NEVADA WETLANDS** THREATS AND CHALLENGES

# Wetland threats

- 52-90% of wetland acreage lost in the last 200 years
- Few wetlands jurisdictional under CWA; minimal state regulatory protection
- Climate change vulnerability
- Vegetated wetlands disproportionately privately owned and necessary for industry/ag

### **Management challenges**

- Wetland work split amongst dozens of agencies
- >85% of wetlands have not been surveyed

= Need for statewide Wetland Program and Plan!

# WETLAND PROGRAM PLAN OBJECTIVES

### Assessment, Inventory, and Monitoring

- Develop Level 1 and 2 survey tools
- Expand inventory efforts
- Wetland database

### **Voluntary Restoration and Protection**

- Define restoration goals
- Identify priority wetlands
- Guidance on techniques for restoration
- Tracking of restoration projects

### **Sustainable Financing**

- Funding for staff and wetland projects
- Coordination to maximize funding

### Stakeholder Involvement is part of each Objective

# **WPP development**

Led by NDNH Stakeholder survey 1:1 meetings w/ wetland partners

# WPDG-FUNDED WORK LINKING WPP OBJECTIVES TO '19 AND '21 WPDG PROJECT TASKS\*

		Core Elements		
		Assessment, Inventory, and Monitoring	Voluntary Restoration and Protection	Sustainable Financing
WPDG Tasks	WetBar development	Х	Х	
	Spring surveys and SpringsOnline	X	X	
	Wetland-dependent species	Х		
	Wetland Program Coordinator and WPP update	X	Х	Х

# **WETBAR**

# LEVEL 1 WETLAND ASSESSMENT TOOL

Developed by Dr. Ken McGwire at the Desert Research Institute Funded in '19 and '21 WPDG

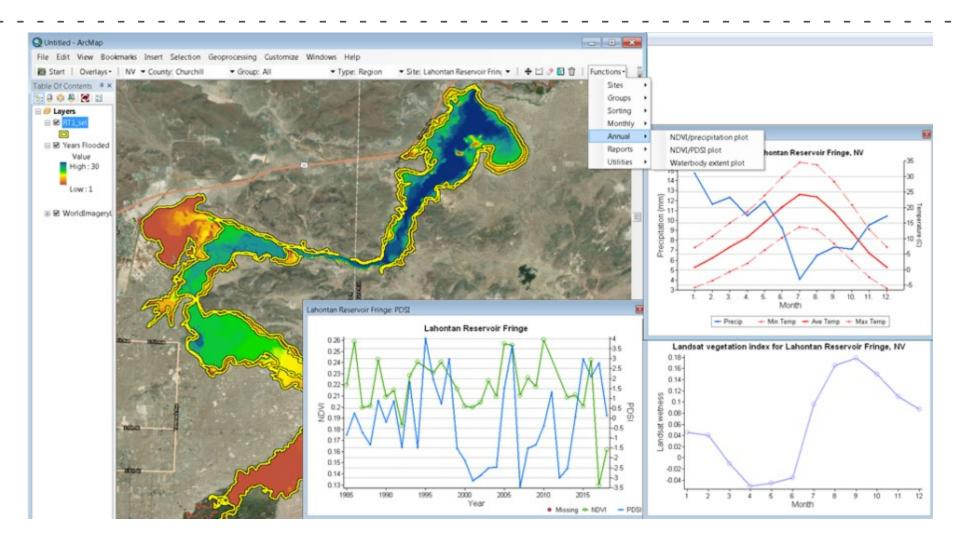
# **GIS-based toolbar to easily integrate and analyze:**

- Landsat imagery from 1985-present; other aerial imagery
- Web-based data (wells, stream gauges, climate, soils, land ownership, etc.)
- No GIS experience required

### WetBar uses:

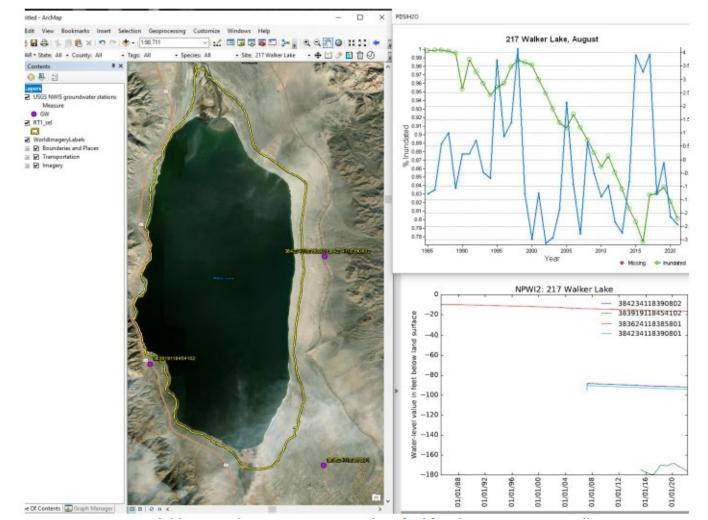
- Pre-survey site analysis
- Trend assessment of vegetation vigor (NDVI), waterbody extent
- Comparison to trends of nearby ground/surface water, climate, etc
- Assessments of specific sites or statewide
- Identifying restoration sites, habitat for Lahontan Cutthroat Trout

# WETBAR EXAMPLE WETBAR ANALYSIS



Annual NDVI, precipitation, and temperature at Lahontan Reservoir. Courtesy of Dr. Ken McGwire, DRI

# WETBAR EXAMPLE WETBAR ANALYSIS



Comparison of Walker Lake inundation, PDSI, and nearby well levels. Courtesy of Dr. Ken McGwire, DRI

# **SPRING SURVEYS AND DATA MANAGEMENT**

Led by the Springs Stewardship Institute Funded in '19 and '21 WPDG

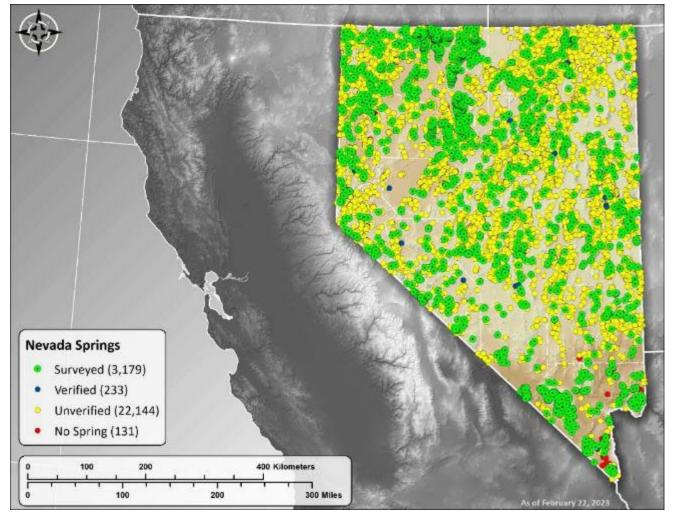
# **Springs inventorying**

- >500 springs surveyed throughout NV
- Surveys include hydrology, water chemistry, plant species composition, condition, geomorphology, sensitive species (springsnails) and more
- Focus on understudied areas

### **SpringsOnline improvements**

- <a href="https://springsdata.org/">https://springsdata.org/</a>
- Free, publicly accessible, secure database for biologic, hydrologic, and geomorphic data on springs ecosystems
- Automatic reports for easy communication

# SPRING SURVEYS INVENTORY PROGRESS



**Courtesy of Dr. Jeff Jenness, SSI** 



# WETLAND DEPENDENT SPECIES

# Led by The Nature Conservancy and NDNH Funded in '19 WPDG

- Data mining for 66 at-risk wetland dependent species
  - Lit reviews
  - Compilation from agencies
- Data incorporated in statewide sensitive species database (Biotics)





# WETLAND PLAN UPDATES

# Led by NDNH Funded in '21 WPDG

- Funded full-time Wetland Program Coordinator
- Updating the WPP for 2023-2028
- Coordinating and collaborating with wetland stakeholders





# WHAT'S NEXT? FUTURE AND ONGOING WETLAND PROJECTS

### Surveys of rare wetlands

• Fens and vernal pools (regional priority)

### Wetland reference sites

- Documenting and describing pristine wetlands
- References for restoration

### **Spring surveys**

• Under-surveyed areas and springsnail habitat

### Wetland outreach


• Communication and collaboration with wetland stakeholders

### And more....

# WETLAND PROGRAM PARTNERS THANK YOU!









Other partners that provided feedback and engaged in wetland work:

US Forest Service Bureau of Land Management US Fish and Wildlife Service US Geological Survey Nevada Division of Environmental Protection Nevada Department of Wildlife Pyramid Lake Paiute Tribe Riparian Creeks and Communities Team USDA National Resource Conservation Service Nevada Division of Water Resources Friends of Nevada Wilderness

And many more...

# Questions?



# Contact

**Chantal Iosso, Wetland Program Coordinator** Nevada Division of Natural Heritage Phone: 775-684-2907 Email: ciosso@heritage.nv.gov

