Data Management for Assumption of the 404 Program Oregon

ASWM Section 404 Assumption Project Webinar Series Eric Metz, PWS, Oregon Department of State Lands

June 17, 2020



DISCLAIMER:

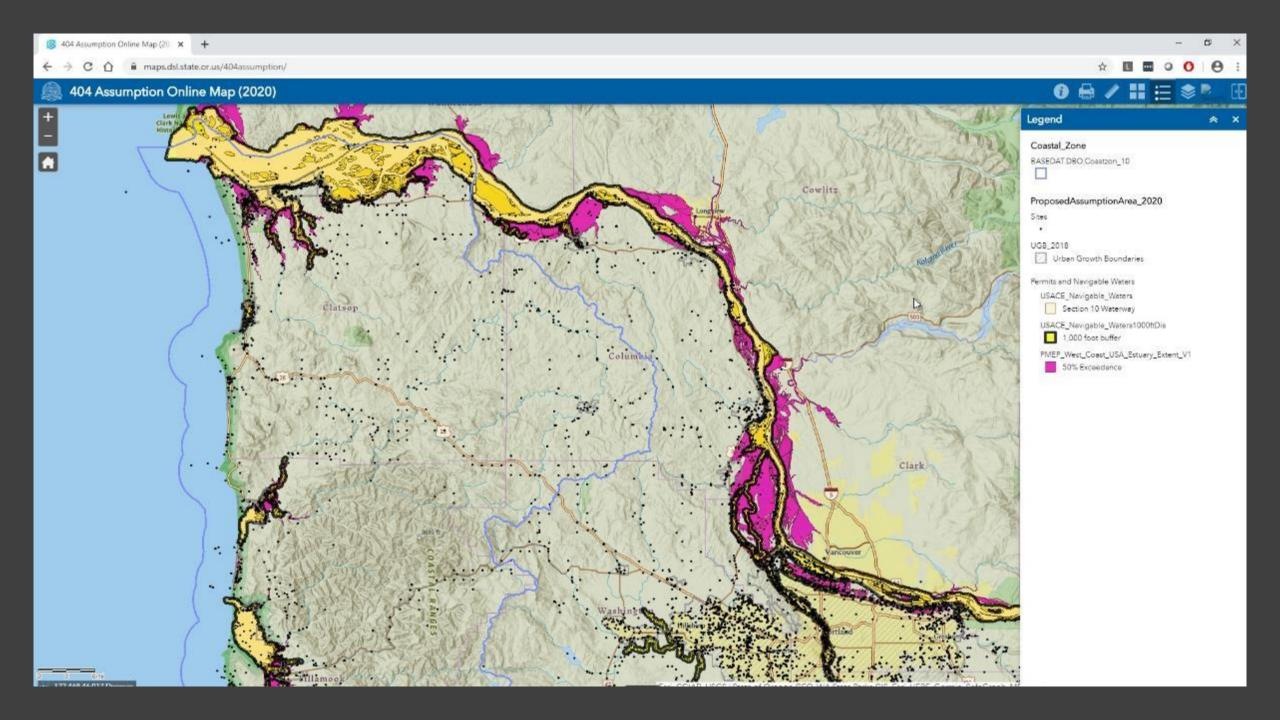
This map is for illustrative and administrative purposes only. The map is not to be used for delineating the jurisdictional boundaries of waters of the U.S. It is a tool to help quickly identify a potential boundary of waters assumed by DSL for permitting under Section 404 of the CWA and the jurisdictional waters retained by the Corps for permitting under Section 404 and Section 10 of the Rivers and Harbors Act. The map shows the approximate extent of Section 10 waters (including navigable waters, waters used in the past and present to transport interstate/foreign commerce, and waters subject to the ebb/flow of the tide) and adjacent wetlands landward to 1,000 feet."

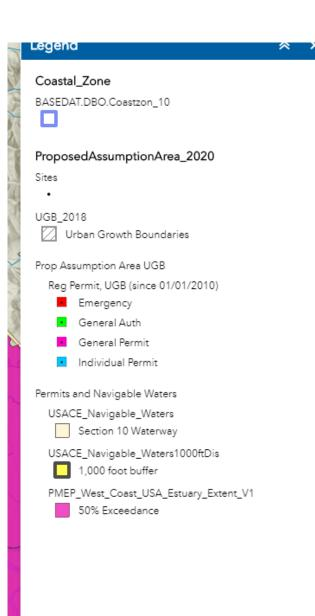
This product is for informational purposes, and may not be suitable for legal, engineering, or surveying purposes. This information or data is provided with the understanding that conclusions drawn from such information are the responsibility of the user. DSL makes no claims, representations or warranties as to the accuracy or completeness of these external data layers.

By checking the box, you are acknowledging that you have read and accepted this disclaimer.

OK

404 Assumption Online Map Disclaimer





Columbia River - Reach B

Extent_Type approximate extent of tidal

wetlands

Data_Source PMEP/PC Trask

PMEP_EstuaryID 2,026

Count_Polygons 30

Estuary_Name Columbia River - Reach B

Link 2026_Columbia River -

Reach B

PMEP_Region Washington, Oregon,

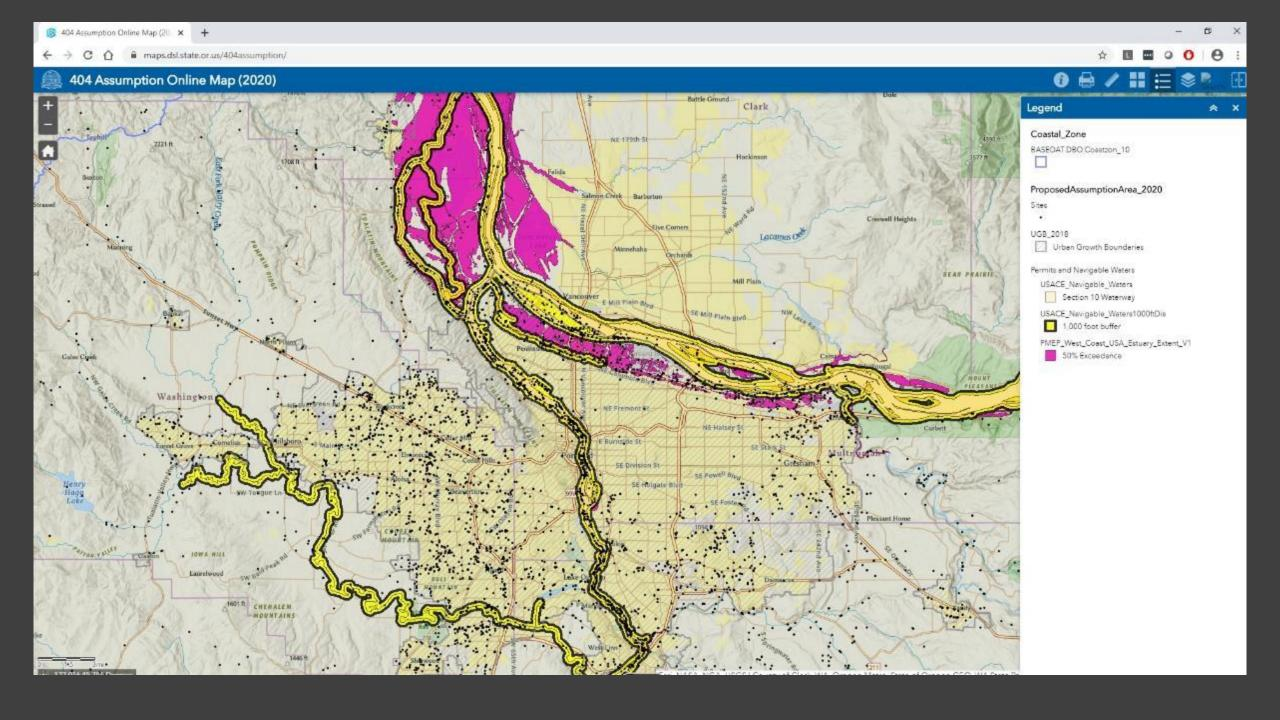
Northern California Coast

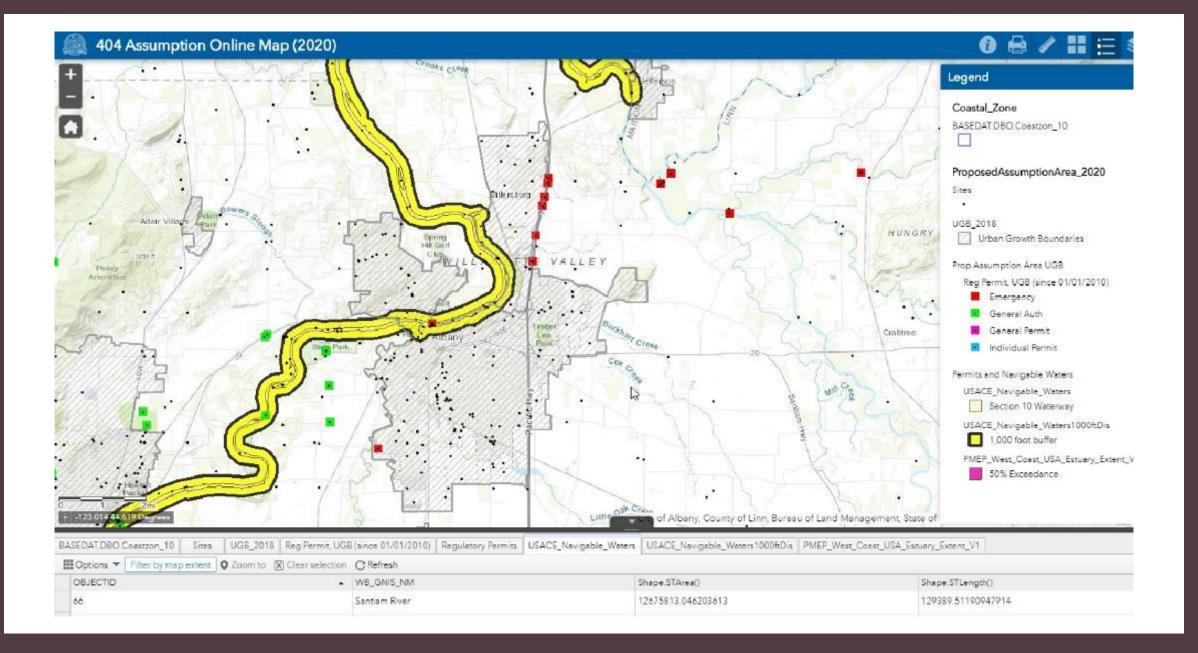
CMECS_Class Riverine Estuary

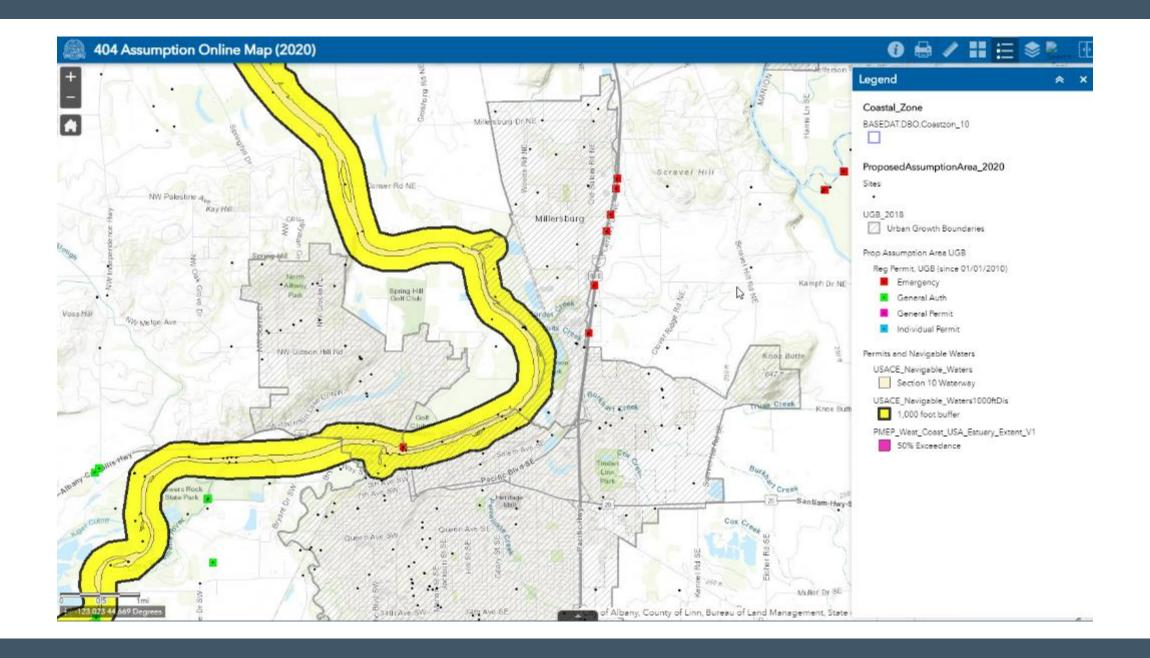
Hectares 34,094.66

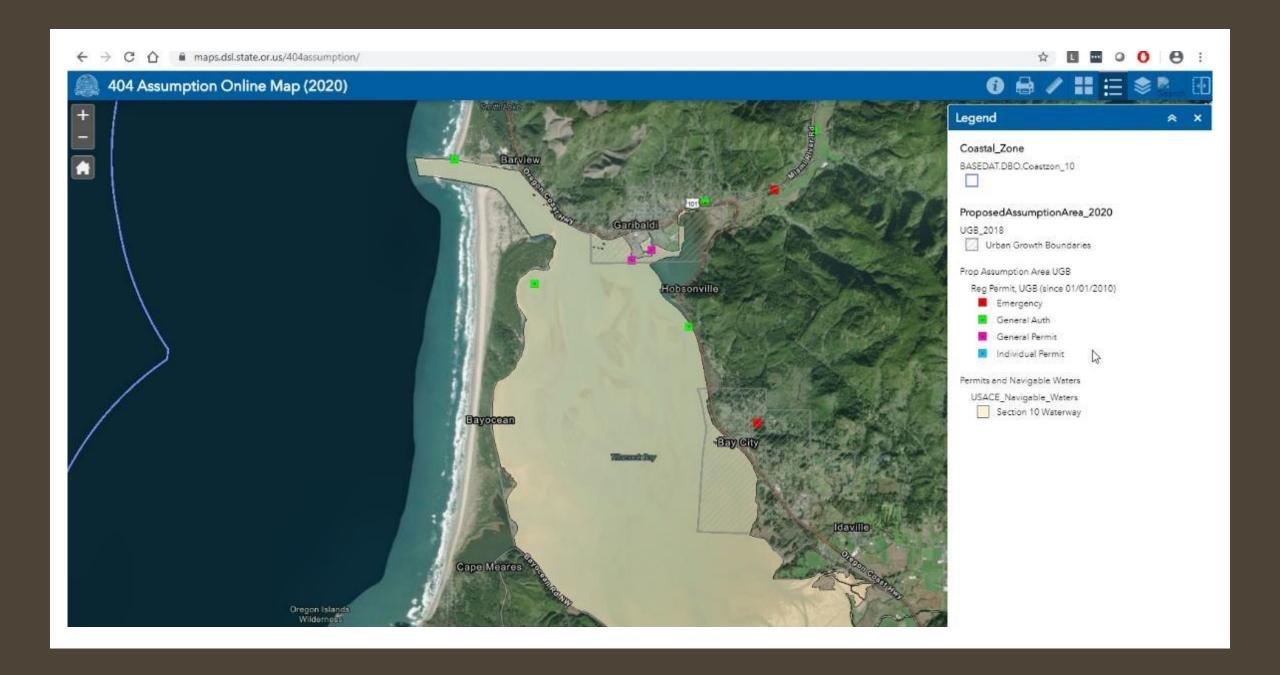
Zoom to •••











Oregon 404 Assumption Project Team

Department of State Lands

Bill Ryan, Deputy Director
Eric Metz, Team Lead
Barbe Poage, 404 Assumption Program Analyst
Randy Sounhein, GIS Specialist

Oregon Department of Fish & Wildlife (ODFW)

Michele Weaver, ESA Program Specialist ODFW – Fish Division

DSL is solely responsible for the contents of this presentation. No endorsement by any other state or federal agency is expressed or implied.