DISTRICT WETLAND AND STREAM PERMIT SCREENING TOOL

DEPARTMENT OF COLUMBIA DEPARTMENT OF COLUMBIA DEPARTMENT OF COLUMBIA

DC Wetland/Stream Permit Screening Tool

DOEE created a tool that screens all E&S, stormwater, wells, and floodplain permit applications for potential stream and wetland permitting requirements.

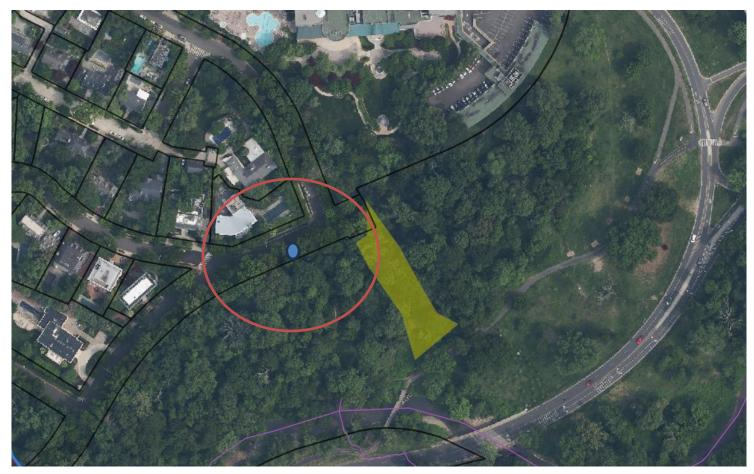
Goals:

- Close gaps inter-agency, intentional, and non-intentional
- Avoid net loss
- Provide clear expectations to permitted community
- Program preservation

How Does It Work?

SGS = DOEE's online application system

 Applications for E&S, stormwater, wells, and floodplain permits enter address/property lot into SGS - automatically scanned for potential wetlands and streams within 100ft or less



How Does It Work?

- SGS populates a weekly list of projects that fall within 100 ft or less of wetland/stream
- Wetland and stream regulatory staff review list and contact reviewer/applicant if further review is required



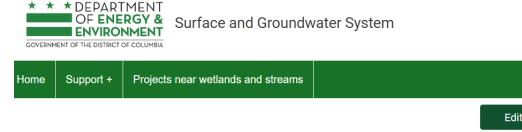
Linear/Projects With No Address

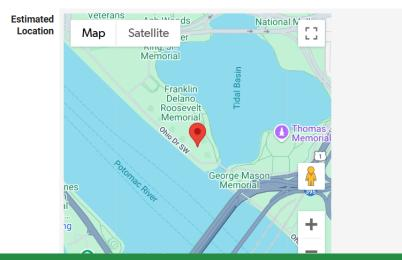
- SGS team drew 25m x 25m grid across
 District
- If any point in a grid was within 18m of mapped wetlands or streams = "hit"
- "hits" saved into a reference table



Linear/Projects with No Address

- Applicants drop a pin or enter lat/long into SGS
- If lat/long falls into any grid that contains a "hit" point flagged for review





Please drag and drop the pin to the approximate project location in the map below:



Wetland and Stream Permit Screening Tool

- Wetland staff review weekly table of projects that may impact wetlands or streams
- Contact either permit review staff or applicant for more information

	DEPART OF ENE ENVIRO	RGY & Surf	ace and Gro	oundwater	System			Welco
Home	Support +	Projects near v	wetlands and stre	eams				
					Homepage Bac	k Refresh		
		Search reco	ords	Q (Y)	Status	17 projects where Status is 1. decide		
		~	Date submitted ↑	Plan/permit number	Address	Review(s) required	Reviewer(s)	
		✓ Well per	rmit (5 projects)	002 1002, ,	1.152 INFORCECOL	tten construction remit	NIDON CHO	•
		0	09-05-2024	SB2400279	900 Ohio Drive SW	Well Construction Permit	Anthony Harding	
		0	10-02-2024	SB2500003	1050 Thomas Jefferson Street NW	Well Construction Permit	KiDon Cho	
	✓ Plan (12 projects)							
		0						
		<i>∂</i> ©	06-19-2024	s22865	901 Rhode Island Avenue NE	ESC	Saba Gharavi	
		1 O	08-14-2024	s23117	27 Ohio Drive SW	ESC	Saba Gharavi	
		0°	09-18-2024	s23302	4660 Broad Branch Road NW	ESC	Nykia Barnes	-

Wetland and Stream Permit Screening Tool

Phase 1 of Implementation:

- Internal notifications only
- Avoid sounding false alarms for applicants
- Closing internal gaps
- Encouraging avoidance and minimization
- Increasing awareness
- Avoiding surprises
- Program preservation

Phase 2:

 May want to tweak distance from wetlands and streams in query





Questions / Comments?

Jennifer Dietzen

Environmental Protection Specialist Regulatory Review Division <u>Jennifer.dietzen@dc.gov</u>

202-481-3942

